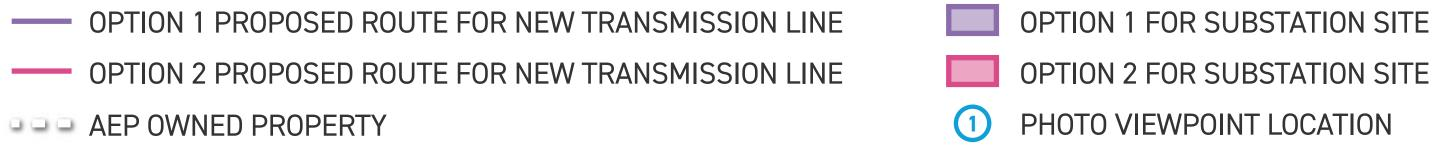
Transmission Line Project

OPTION 2 FOR SUBSTATION SITE







Transmission Line Project

Photo Viewpoint 1 • Substation Option 2

DATE: 4/14/2023 **TIME:** 1:18 PM **DIRECTION:** EAST

OPTION 2 PROPOSED ROUTE FOR NEW TRANSMISSION LINE

OPTION 2 FOR SUBSTATION SITE


AEP OWNED PROPERTY

1 PHOTO VIEWPOINT LOCATION









Transmission Line Project

Photo Viewpoint 2 • Substation Option 2

DATE: 4/14/2023 TIME: 12:05 PM DIRECTION: NORTH

OPTION 2 PROPOSED ROUTE FOR NEW TRANSMISSION LINE

OPTION 2 FOR SUBSTATION SITE

AEP OWNED PROPERTY

PHOTO VIEWPOINT LOCATION





The visual simulation is an approximation using the best available data. Final engineering and construction details are not complete.



Transmission Line Project

Photo Viewpoint 3 • Substation Option 1

DATE: 4/14/2023 TIME: 10:44 AM DIRECTION: SOUTHWEST

OPTION 1 PROPOSED ROUTE FOR NEW TRANSMISSION LINE

OPTION 1 FOR SUBSTATION SITE

AEP OWNED PROPERTY

3 PHOTO VIEWPOINT LOCATION







Transmission Line Project

Photo Viewpoint 3 • Substation Option 1

DATE: 4/14/2023 TIME: 10:44 AM DIRECTION: SOUTHWEST

OPTION 1 PROPOSED ROUTE FOR NEW TRANSMISSION LINE

OPTION 1 FOR SUBSTATION SITE

AEP OWNED PROPERTY

PHOTO VIEWPOINT LOCATION







Transmission Line Project

Photo Viewpoint 4 • Substation Option 1

DATE: 4/14/2023 TIME: 12:31 PM DIRECTION: SOUTH

OPTION 1 PROPOSED ROUTE FOR NEW TRANSMISSION LINE


OPTION 1 FOR SUBSTATION SITE

AEP OWNED PROPERTY

PHOTO VIEWPOINT LOCATION









Transmission Line Project

Photo Viewpoint 5 • Substation Option 1

DATE: 4/14/2023 TIME: 11:43 AM DIRECTION: NORTHWEST

OPTION 1 PROPOSED ROUTE FOR NEW TRANSMISSION LINE

OPTION 1 FOR SUBSTATION SITE

AEP OWNED PROPERTY

5 PHOTO VIEWPOINT LOCATION







