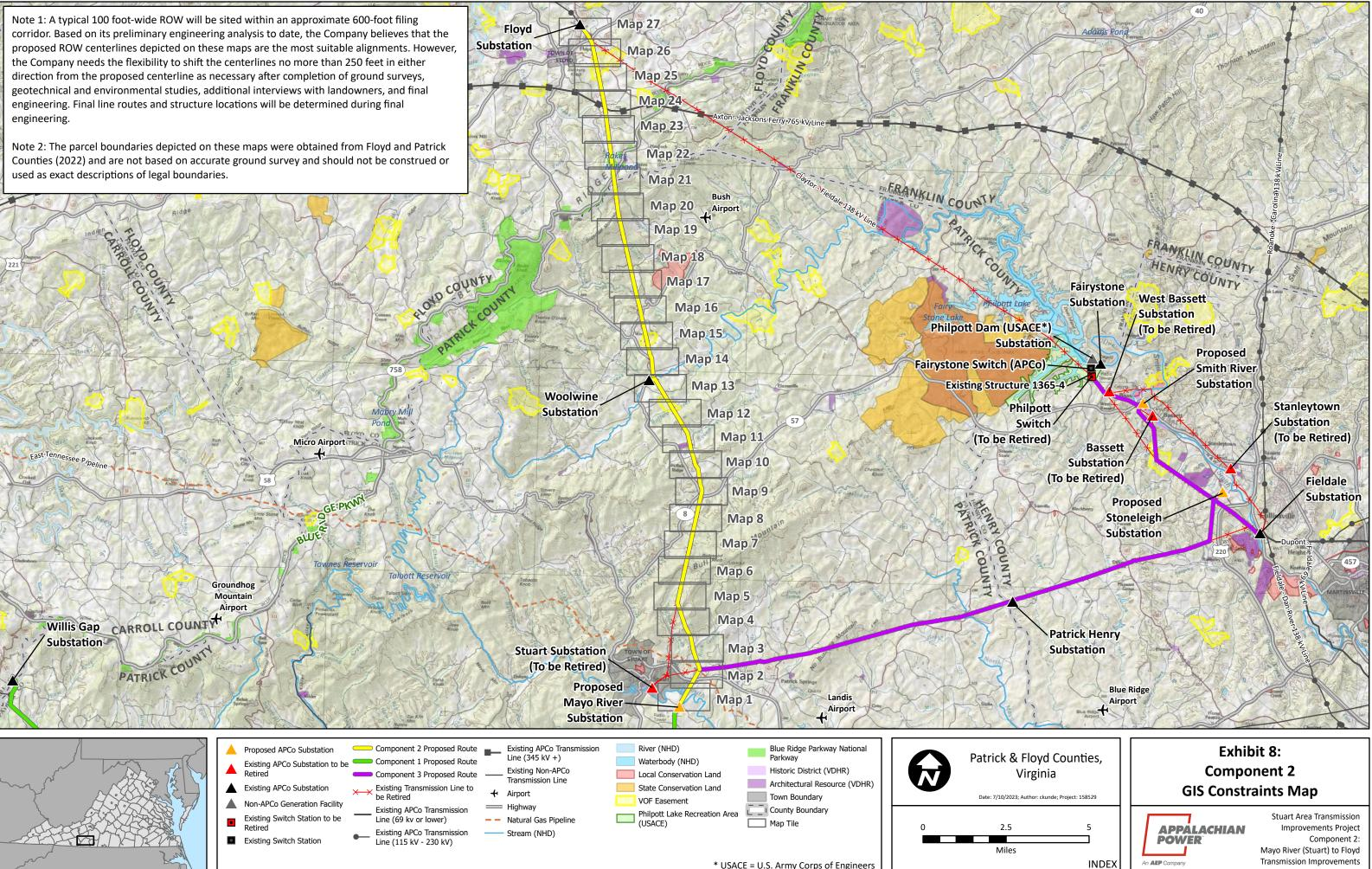
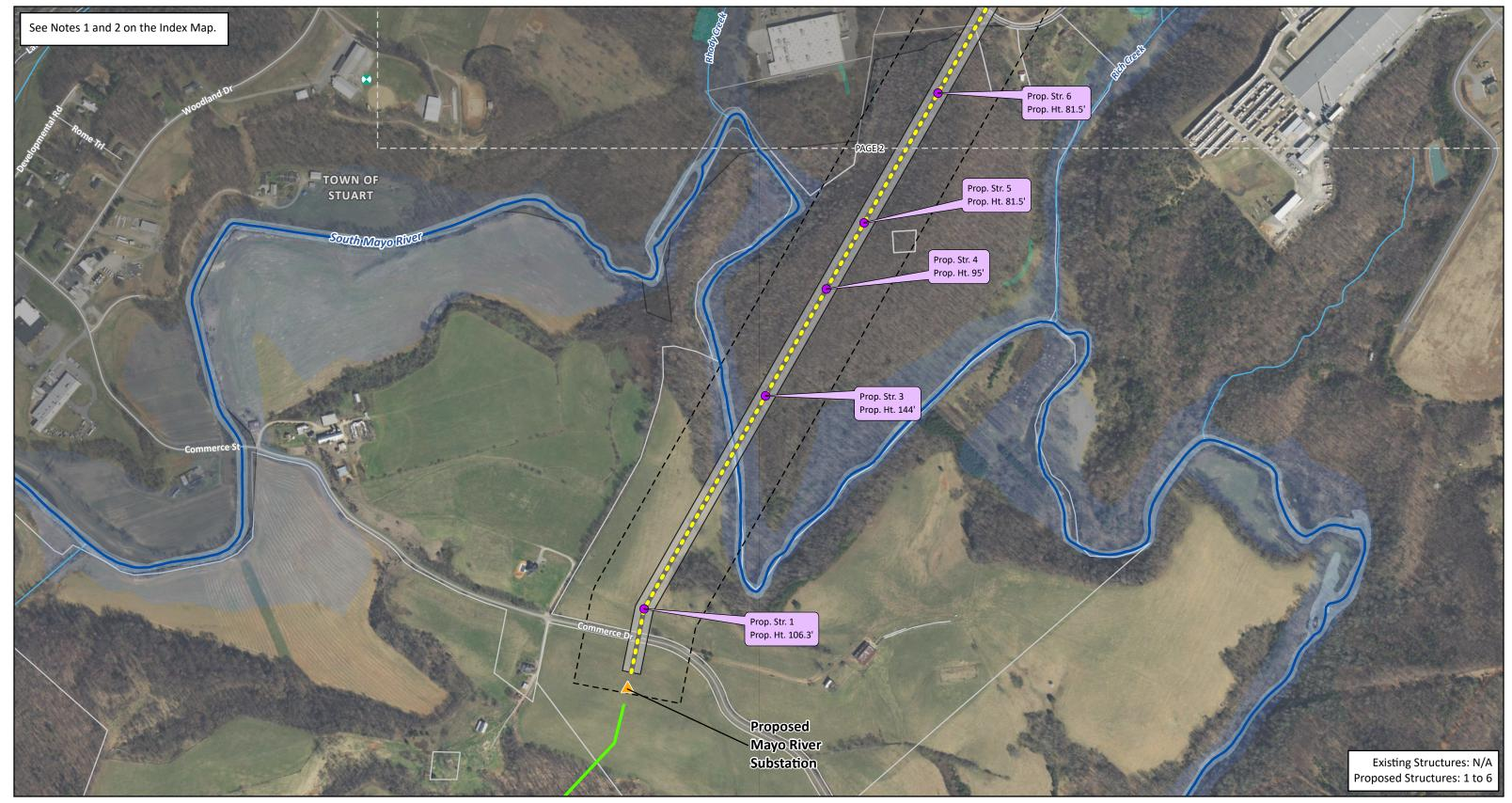
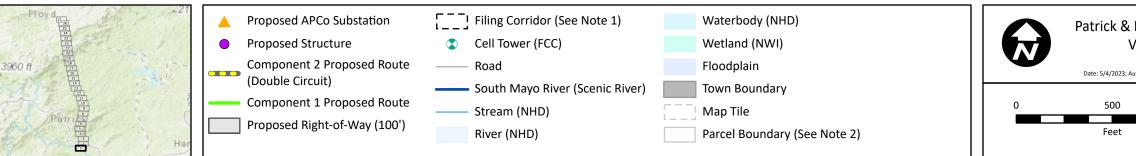
Note 1: A typical 100 foot-wide ROW will be sited within an approximate 600-foot filing corridor. Based on its preliminary engineering analysis to date, the Company believes that the proposed ROW centerlines depicted on these maps are the most suitable alignments. However, the Company needs the flexibility to shift the centerlines no more than 250 feet in either direction from the proposed centerline as necessary after completion of ground surveys, geotechnical and environmental studies, additional interviews with landowners, and final engineering. Final line routes and structure locations will be determined during final engineering.







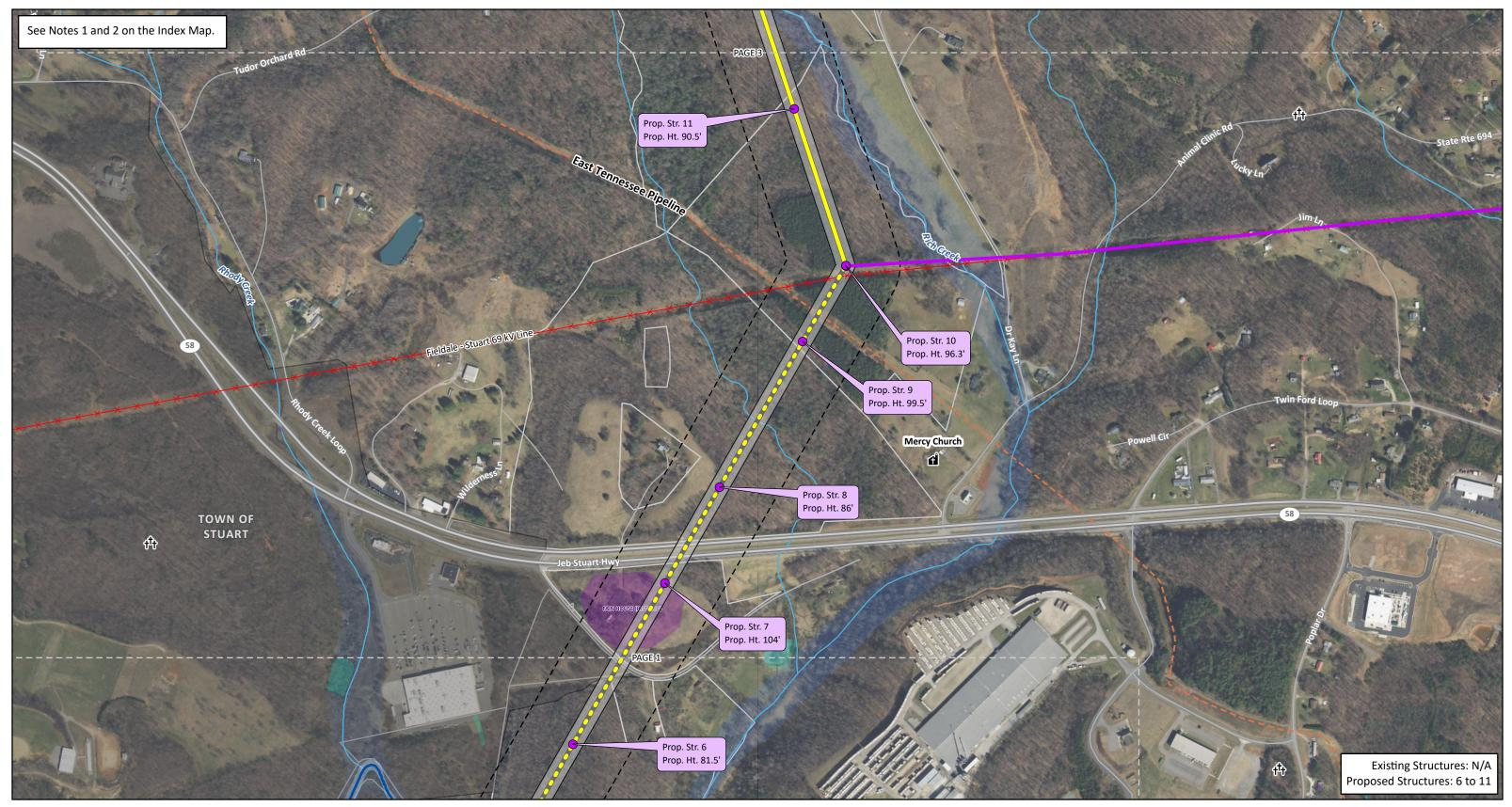
Date: 5/4/2023; Author: elundy; Project: 158529

1,000

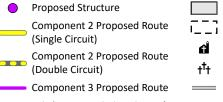
Map 1 of 27

Exhibit 8: Component 2 GIS Constraints Map









Existing Transmission Line to be Retired

Proposed Right-of-Way (100') Filing Corridor (See Note 1)

Place of Worship

††† Cemetery

—— Highway

Road

--- Natural Gas Pipeline

South Mayo River (Scenic River)

- Stream (NHD)

River (NHD)

Waterbody (NHD) Wetland (NWI)

Floodplain Architectural Resource (VDHR) Town Boundary Map Tile Parcel Boundary (See Note 2)

Patrick & Floyd Counties, Virginia Date: 5/4/2023; Author: elundy; Project: 158529

500 Feet

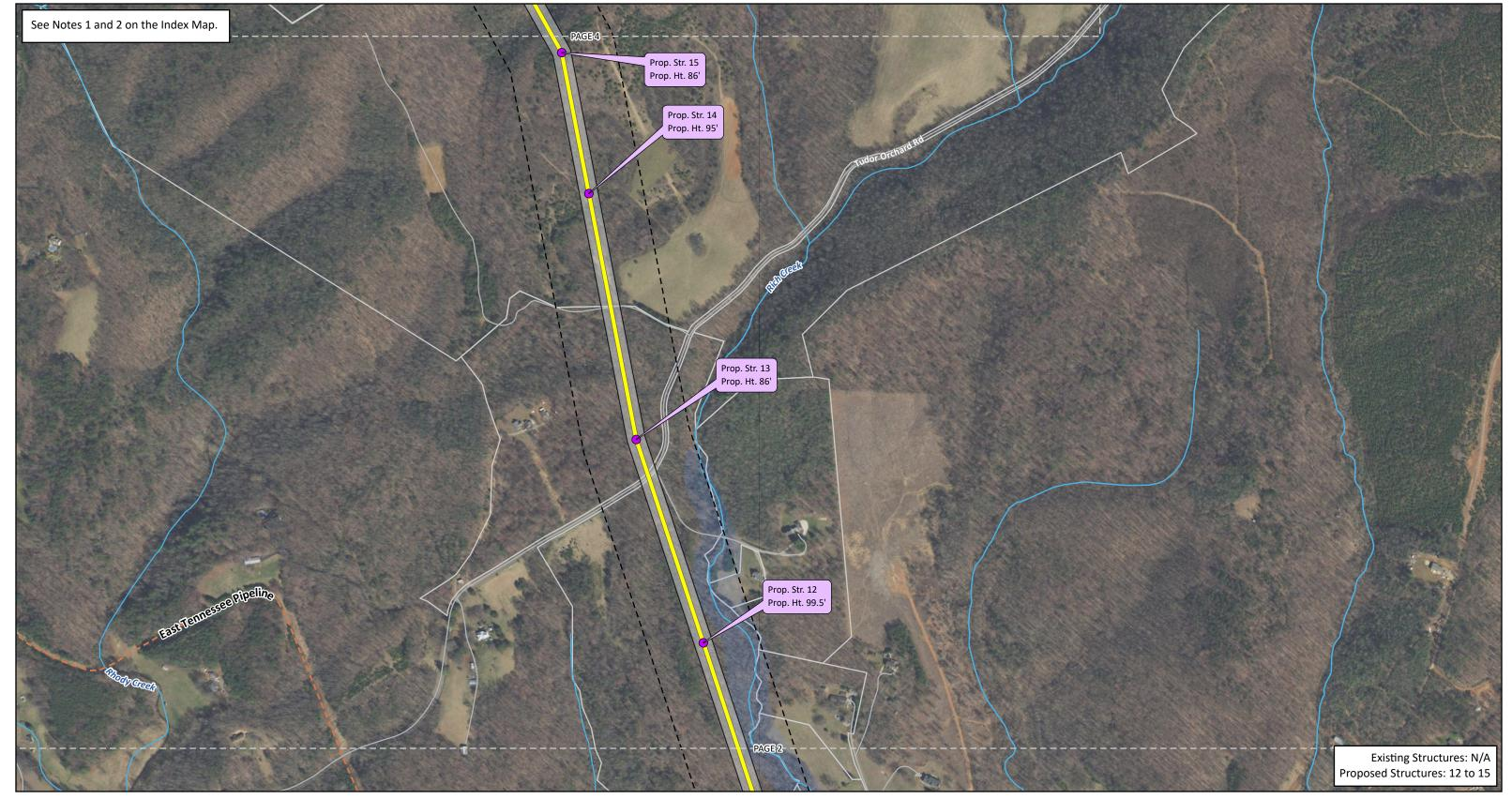
0

1,000

Map 2 of 27

Exhibit 8: Component 2 **GIS Constraints Map**








- Proposed Structure ightarrow
 - Component 2 Proposed Route (Single Circuit)
- Proposed Right-of-Way (100')
- Filing Corridor (See Note 1)

--- Natural Gas Pipeline

—— Stream (NHD)

----- Road

- Floodplain
- - Map Tile
 - Parcel Boundary (See Note 2)



Patrick & Floyd Counties, Virginia

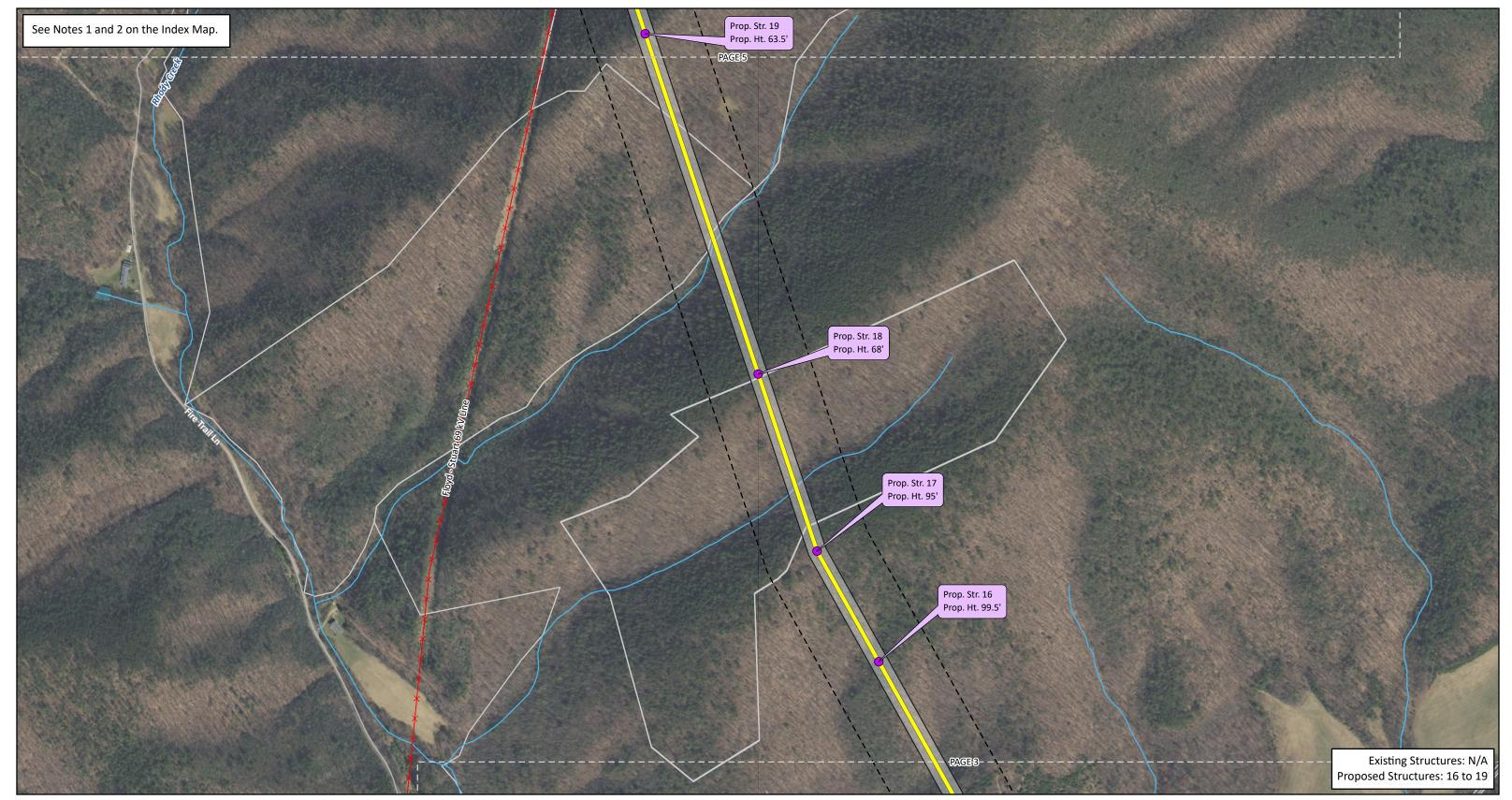
Date: 5/4/2023; Author: elundy; Project: 158529

1,000

Map 3 of 27

Exhibit 8: Component 2 **GIS Constraints Map**







| 21 | | • | Proposed Structure | Proposed Right-of-Way (100') | Waterbody (NHD) | | Patrick & |
|-----|----|----|--|------------------------------|------------------------------|---|-------------------|
| | | | Component 2 Proposed Route | Filing Corridor (See Note 1) | Map Tile | | , |
| - | | | (Single Circuit) Existing Transmission Line to be | Road | Parcel Boundary (See Note 2) | | Date: 5/4/2023; / |
| 000 | ×- | —× | Retired | ——— Stream (NHD) | | 0 | 500 |
| E | | | | | | | |
| 1 | | | | | | | Feet |

Floyd Counties, Virginia

Author: elundy; Project: 158529

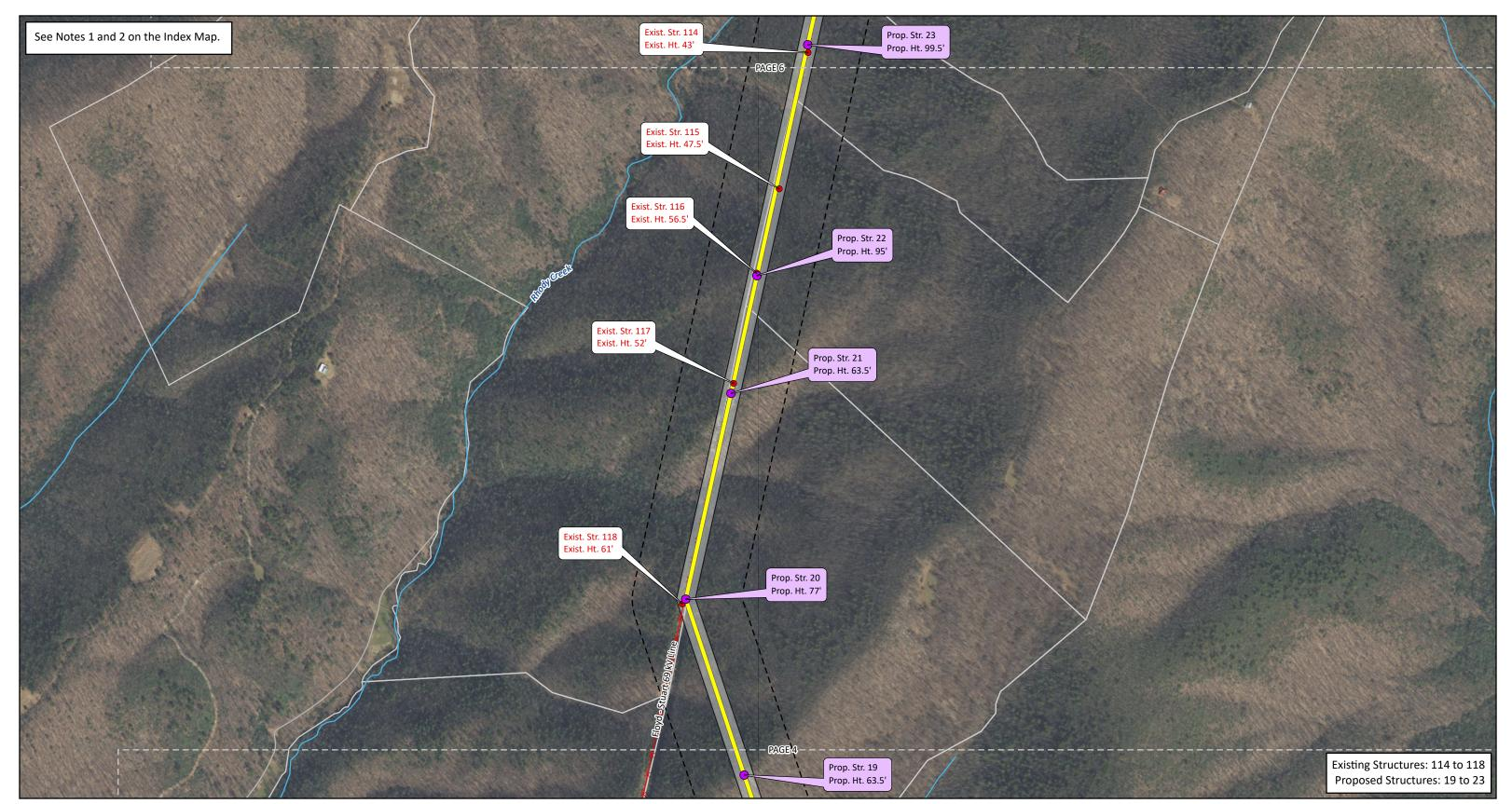
1,000

Map 4 of 27



An AEP Company

Exhibit 8:





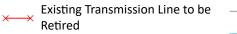
Proposed Structure

Removed

Existing APCo Structure to be

Component 2 Proposed Route (Single Circuit)

ightarrow




Proposed Right-of-Way (100')

Filing Corridor (See Note 1)

----- Road

- Stream (NHD)
- Map Tile

Parcel Boundary (See Note 2)



Patrick & Floyd Counties, Virginia

Date: 5/4/2023; Author: elundy; Project: 158529

1,000

Map 5 of 27




An AEP Company

Exhibit 8:







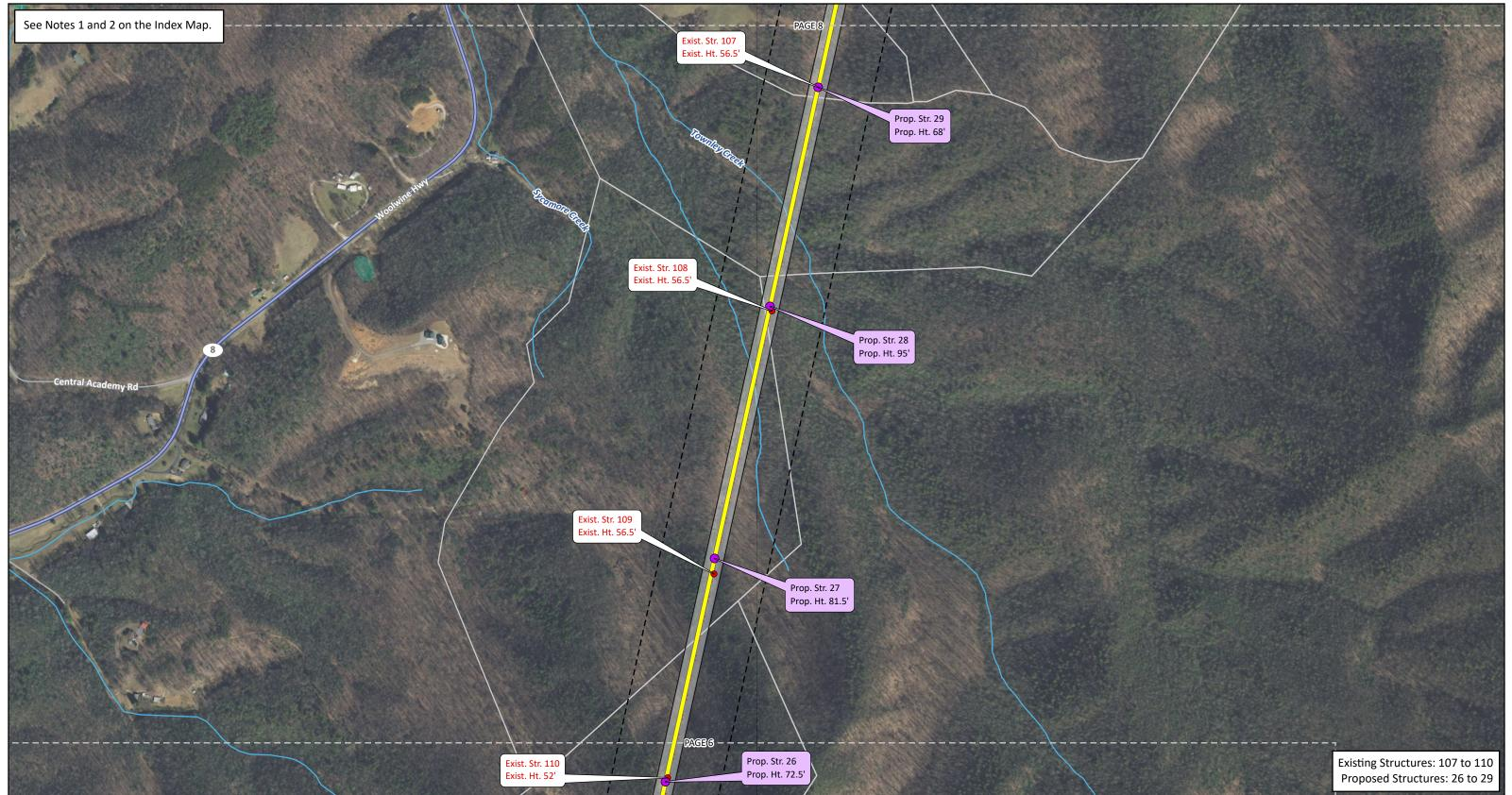
Date: 5/4/2023; Author: elundy; Project: 158529

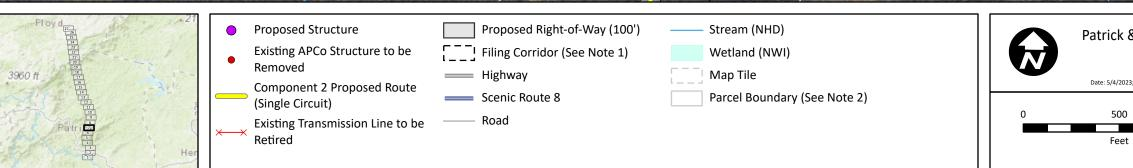
1,000

Map 6 of 27



Exhibit 8:





Date: 5/4/2023; Author: elundy; Project: 158529

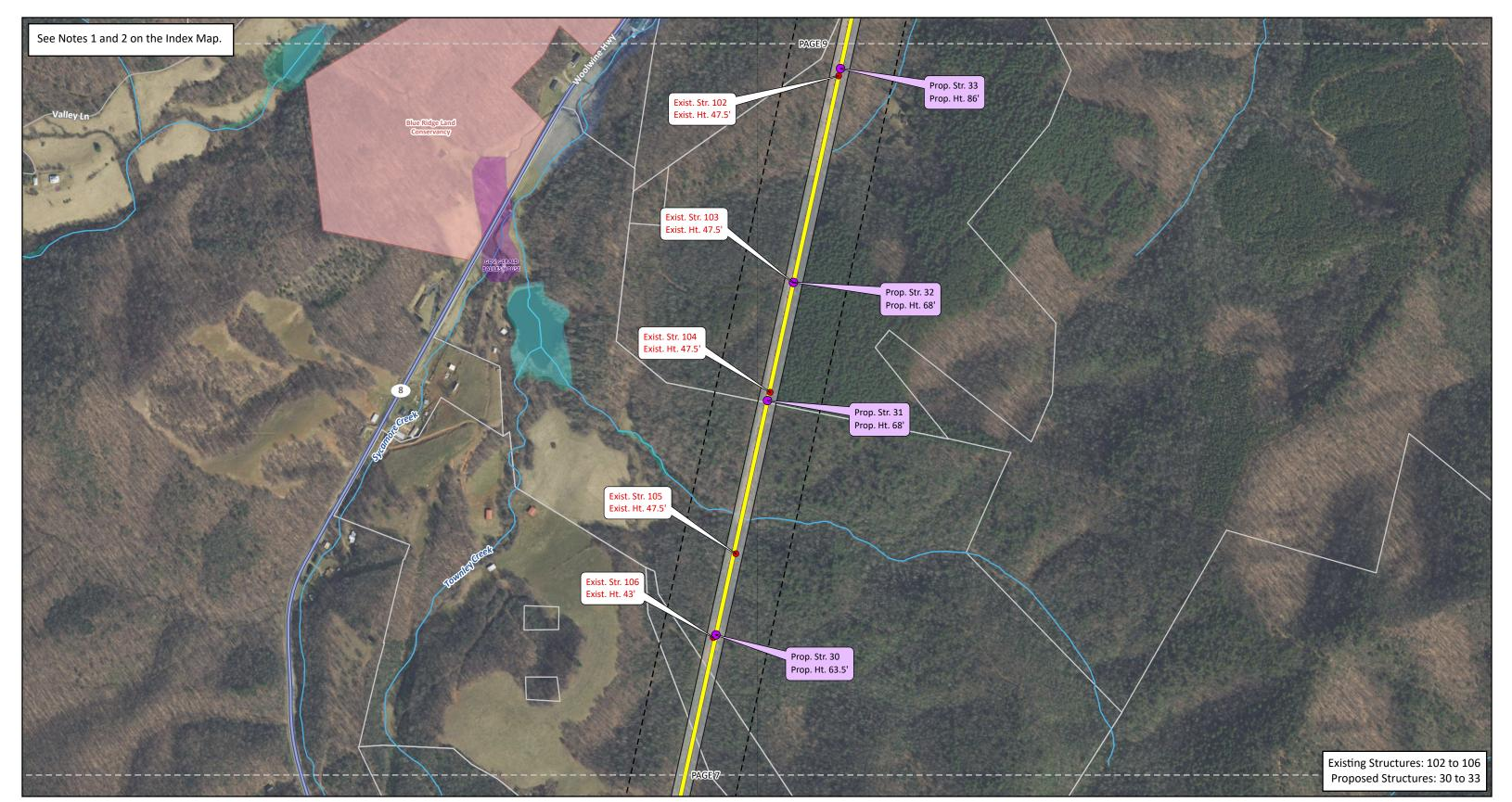
1,000

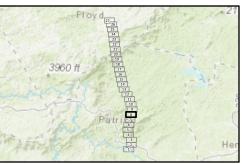
Map 7 of 27




An AEP Company

Exhibit 8:





- Proposed Structure
 Existing APCo Structure to be Removed
 Component 2 Proposed Pouto
 - Component 2 Proposed Route (Single Circuit) Existing Transmission Line to be
 - Retired
 - Proposed Right-of-Way (100')
- _____I Filing Corridor (See Note 1)
- —— Highway
- Scenic Route 8
- ----- Road
- to be _____ Stream (NHD)
 - Waterbody (NHD)
- Wetland (NWI)
 Floodplain
 Local Conservation Land
 Architectural Resource (VDHR)
 Map Tile
- Parcel Boundary (See Note 2)



Date: 5/4/2023; Author: elundy; Project: 158529

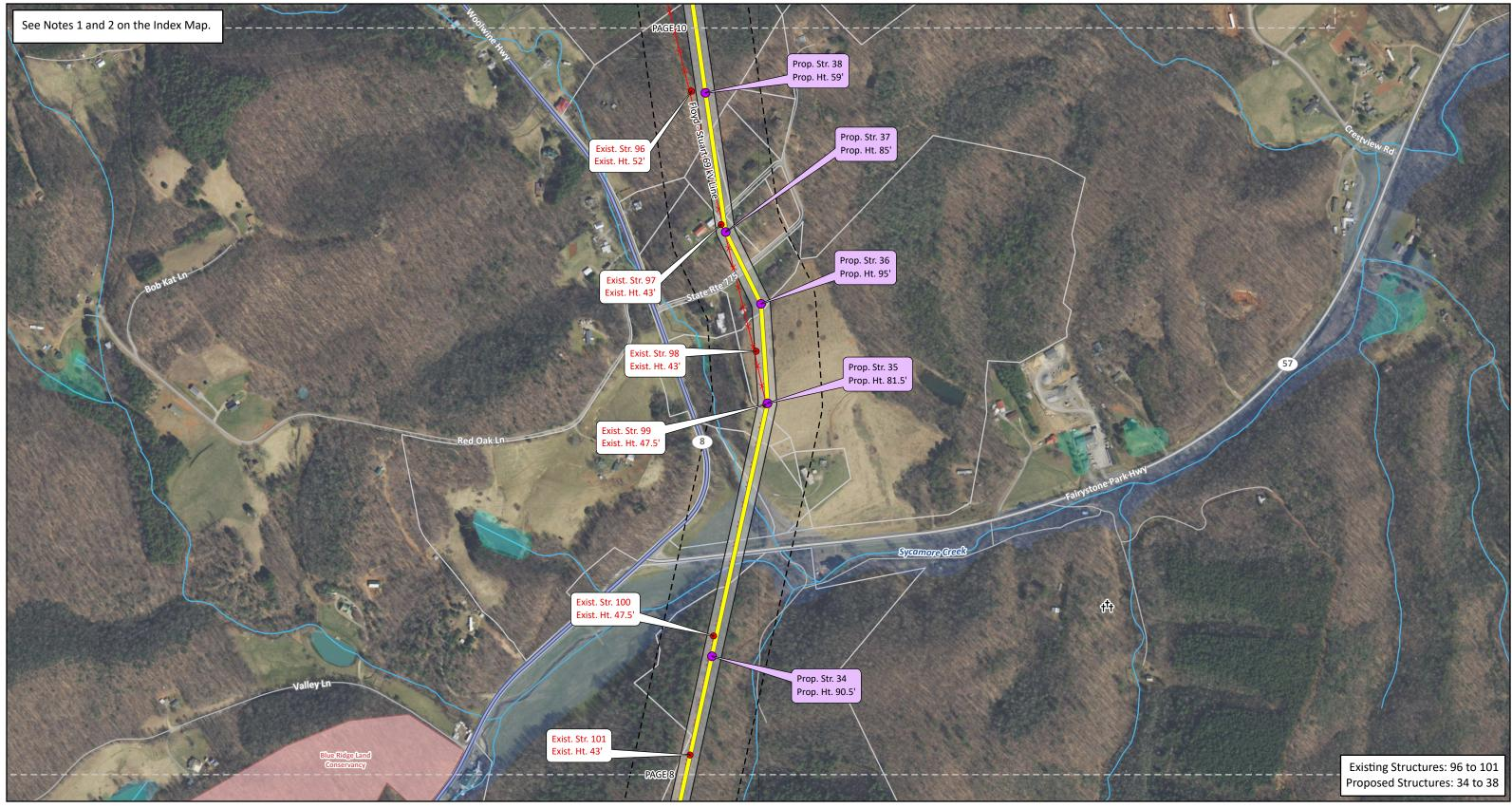
1,000

Map 8 of 27



An AEP Company

Exhibit 8:



| -Floy d | Proposed Structure | I Filing Corridor (See Note 1) | Wetland (NWI) | | Patrick & |
|---------------------------------------|--|--------------------------------|-------------------------------|---|--------------------|
| 242 22 221 | Existing APCo Structure to be | † [†] † Cemetery | Floodplain | | V |
| 3960 ft 17 | Removed | —— Highway | Local Conservation Land | | |
| 16 15 14 | Component 2 Proposed Route (Single Circuit) | Scenic Route 8 | Architectural Resource (VDHR) | | Date: 5/4/2023; Au |
| Patri | Existing Transmission Line to be | Road | Map Tile | 0 | 500 |
| S S S S S S S S S S S S S S S S S S S | Retired | Stream (NHD) | Parcel Boundary (See Note 2) | | Feet |
| Her | Proposed Right-of-Way (100') | Waterbody (NHD) | | | Teet |
| | | | | | |

Floyd Counties, Virginia

Author: elundy; Project: 158529

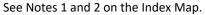
1,000

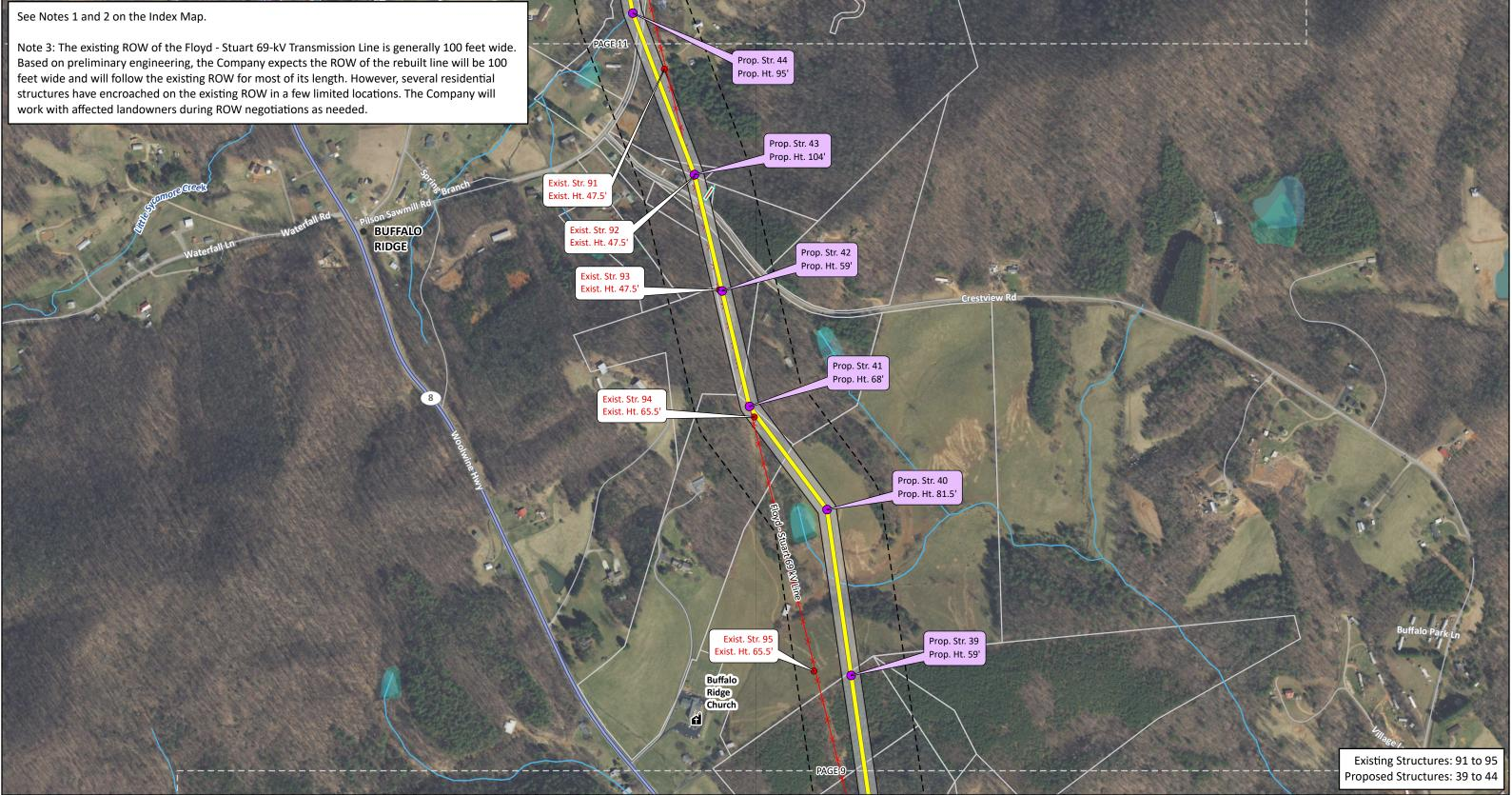
Map 9 of 27



An AEP Company

Exhibit 8:







- Proposed Structure \bigcirc Existing APCo Structure to be Removed
- Component 2 Proposed Route (Single Circuit) Existing Transmission Line to be
 - Retired
- Filing Corridor (See Note 1) Residential Structure (within proposed 100' ROW) (See Note 3) Place of Worship

Proposed Right-of-Way (100')

Populated Place •

fÎ

Highway Scenic Route 8 Road Stream (NHD) Waterbody (NHD)







Patrick & Floyd Counties, Virginia

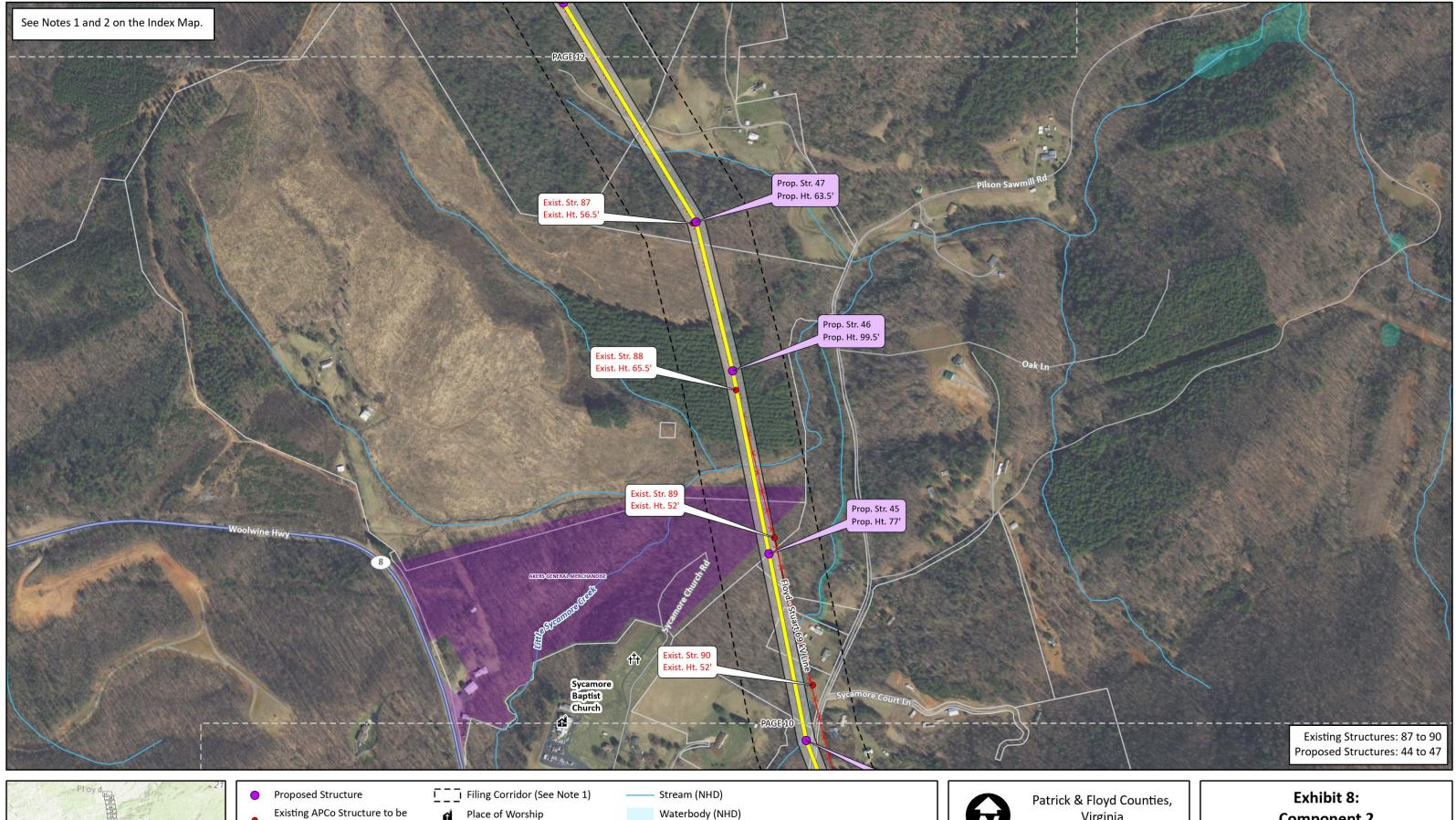
Date: 5/4/2023; Author: elundy; Project: 158529

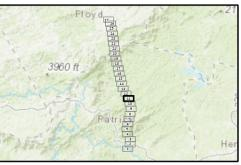
1,000

Map 10 of 27










- Existing APCo Structure to be Removed Component 2 Proposed Route
 - (Single Circuit) Existing Transmission Line to be
 - Retired
 - Proposed Right-of-Way (100')

- A Place of Worship
- t[†]† Cemetery
- =____ Highway
- Scenic Route 8
- ----- Road

- Architectural Resource (VDHR) Map Tile
 - Parcel Boundary (See Note 2)

Wetland (NWI)



Virginia

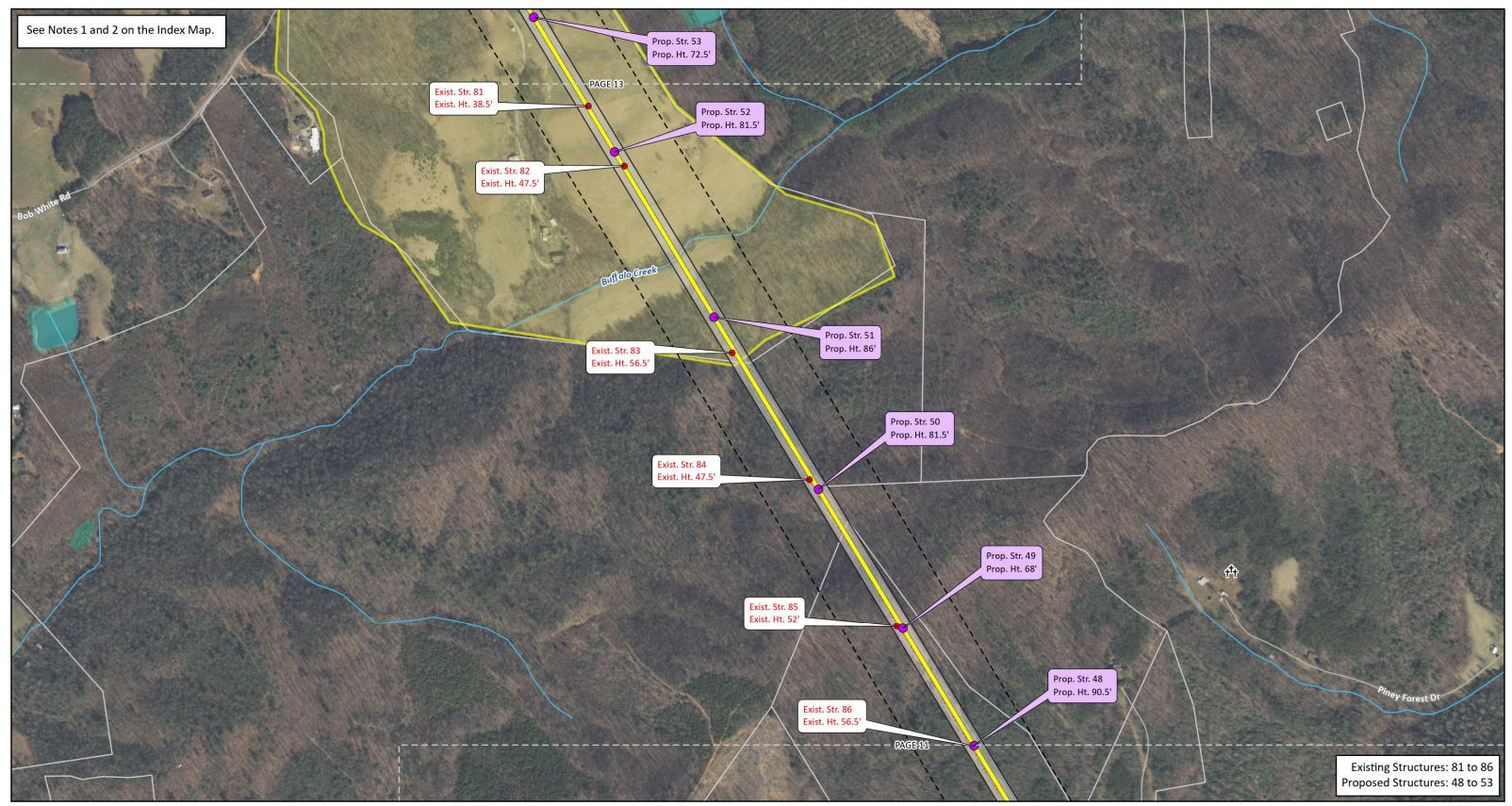
Date: 5/4/2023; Author: elundy; Project: 158529


1,000

Map 11 of 27



An AEP Company





3960 ft

Patrick & Floyd Counties, Virginia

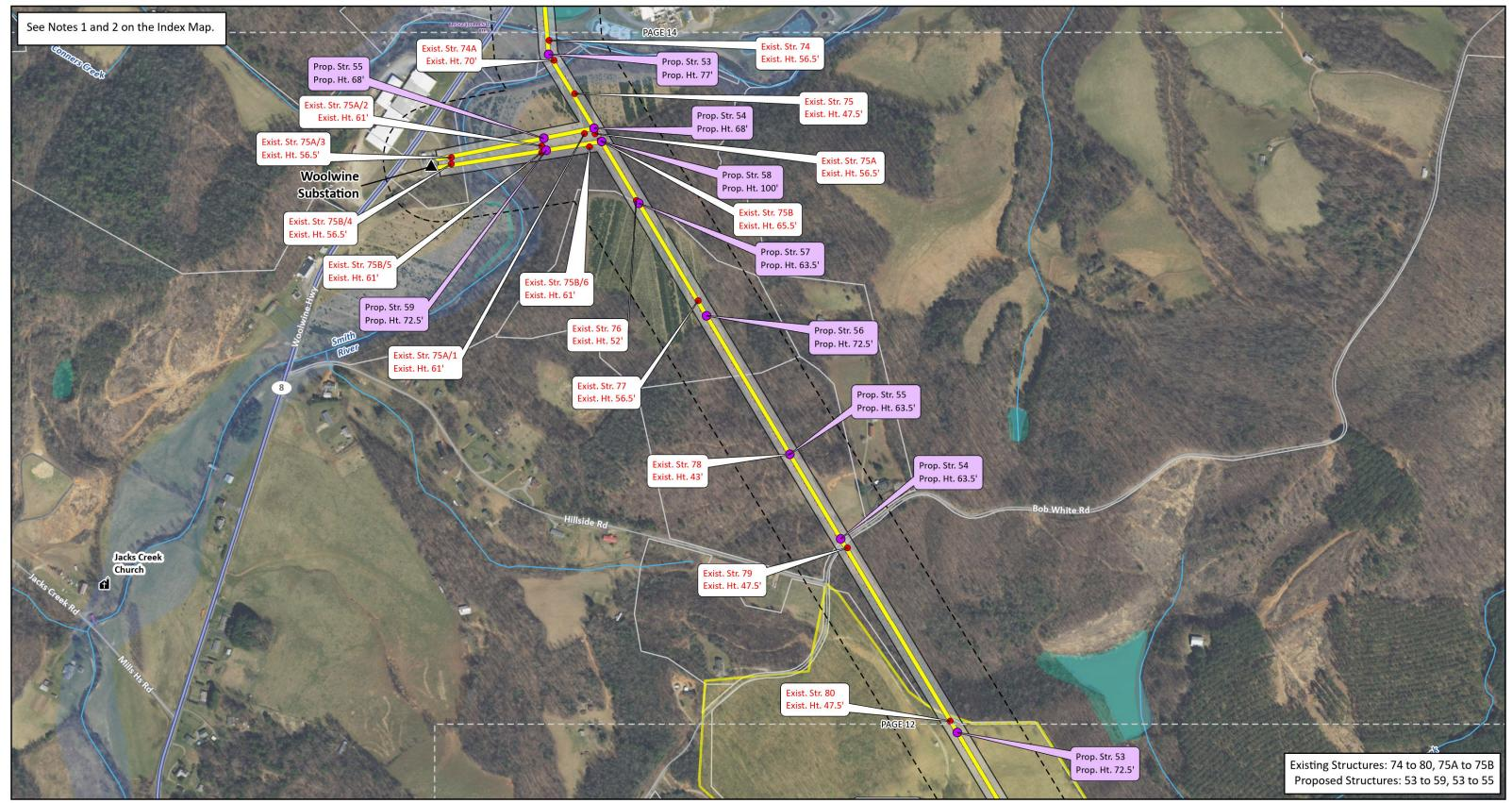
Date: 5/4/2023; Author: elundy; Project: 158529

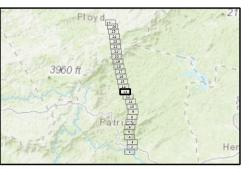
1,000

Map 12 of 27

Exhibit 8: Component 2 **GIS Constraints Map**







Existing Transmission Line to be × Retired Proposed Right-of-Way (100') Existing APCo Structure to be Filing Corridor (See Note 1) Component 2 Proposed Route A Place of Worship =____ Highway

Existing APCo Substation

Proposed Structure


Removed

(Single Circuit)

0

Scenic Route 8 ----- Road Stream (NHD) Waterbody (NHD) Wetland (NWI)





Feet

Patrick & Floyd Counties, Virginia

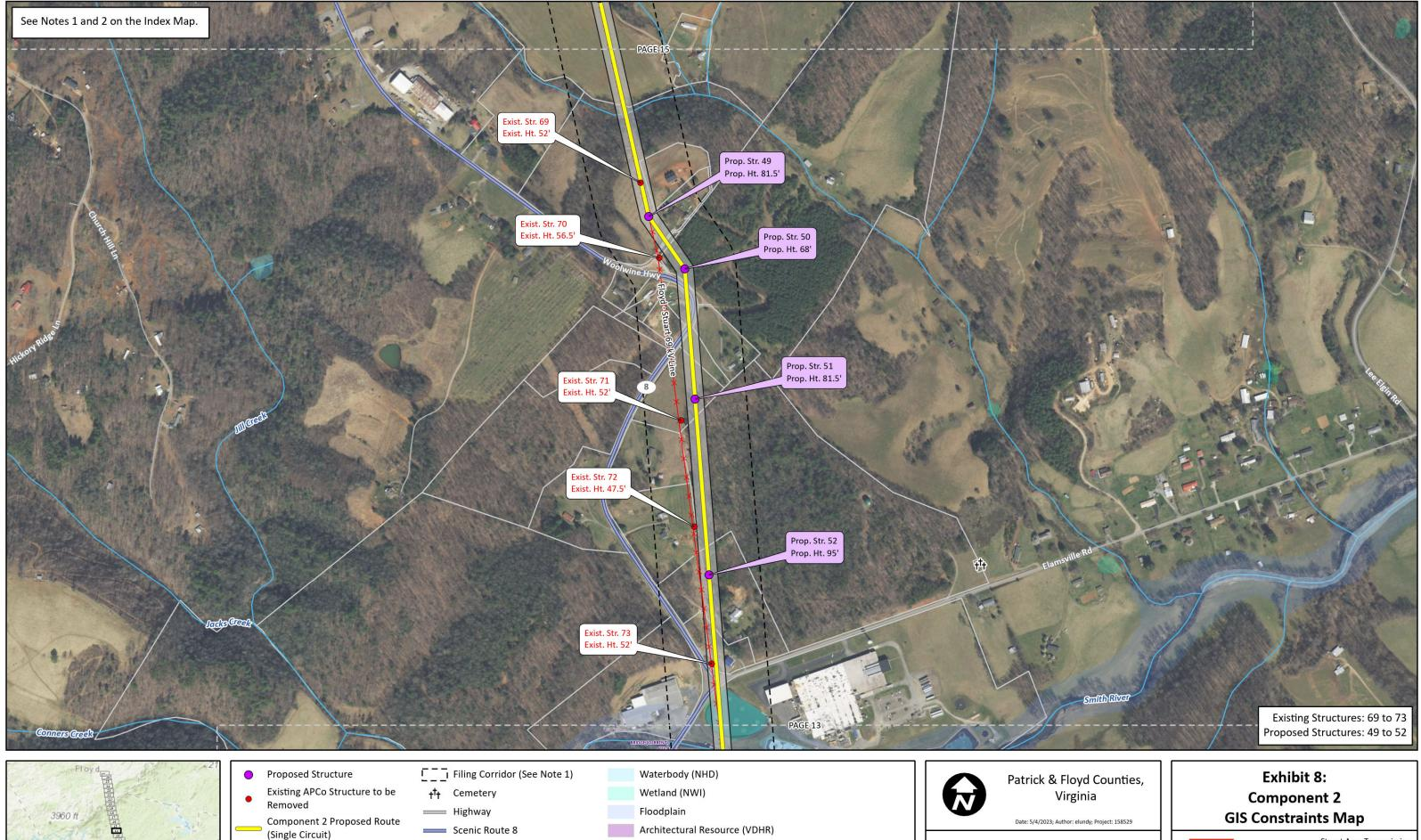
Date: 5/4/2023; Author: elundy; Project: 158529

1,000

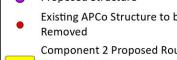
Map 13 of 27

Exhibit 8: **Component 2 GIS Constraints Map**









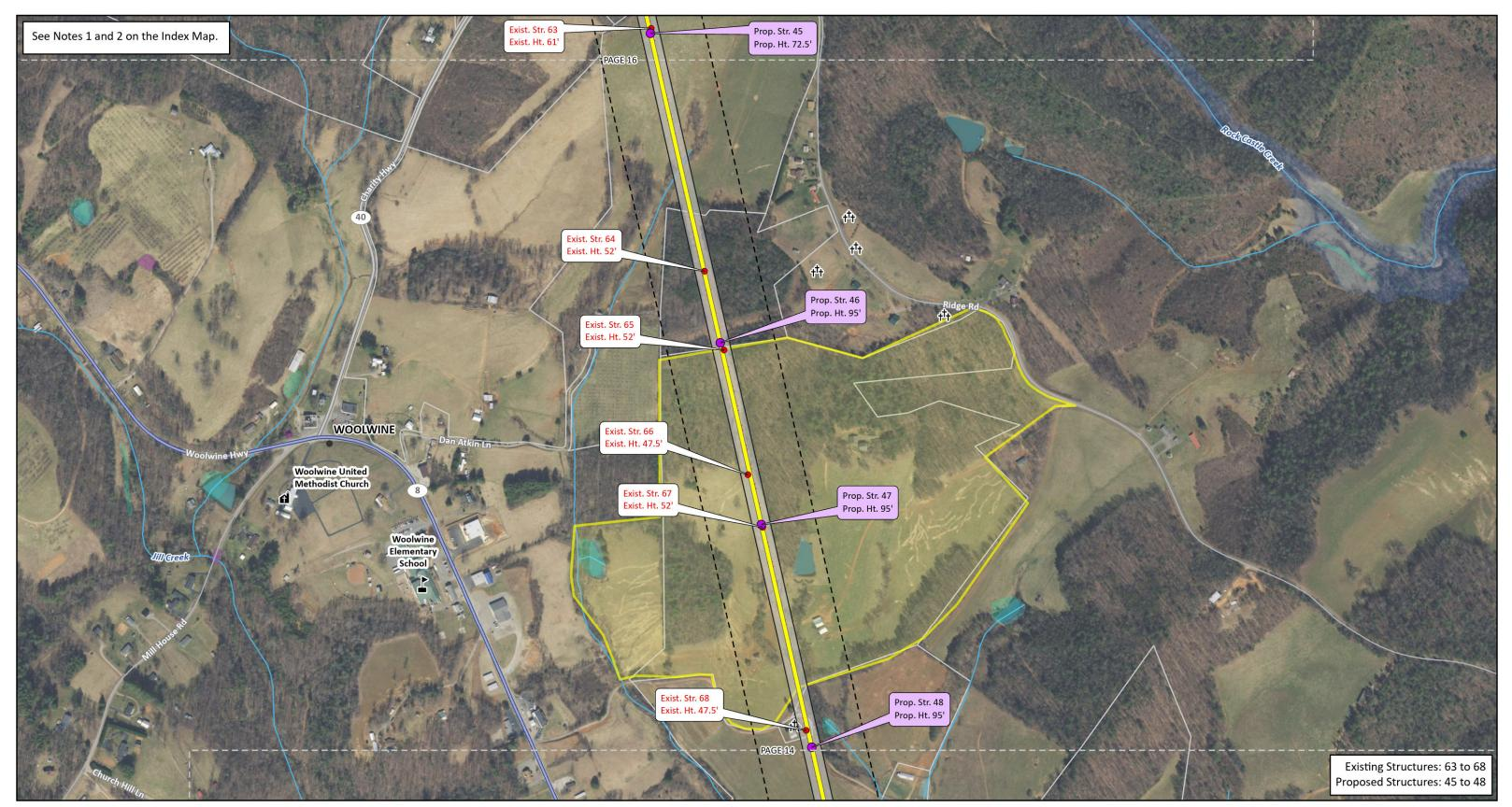
- (Single Circuit) Existing Transmission Line to be
- Retired Proposed Right-of-Way (100')

- Road
 - Stream (NHD)
 - River (NHD)

- Map Tile
 - Parcel Boundary (See Note 2)



An AEP Company





| | Proposed Structure |
|---|--|
| • | Existing APCo Structure to be Removed |
| | Component 2 Proposed Route |

 (Single Circuit)
 Existing Transmission Line to be Retired Place of WorshipSchool

Proposed Right-of-Way (100')

Filing Corridor (See Note 1)

tt Cemetery

ī.,

Populated Place
 Highway
 Scenic Route 8

------ Road ------ Stream (NHD)

Waterbody (NHD)

Wetland (NWI) Floodplain VOF Easement Architectural Resource (VDHR) Map Tile Parcel Boundary (See Note 2)



0 500

Patrick & Floyd Counties, Virginia

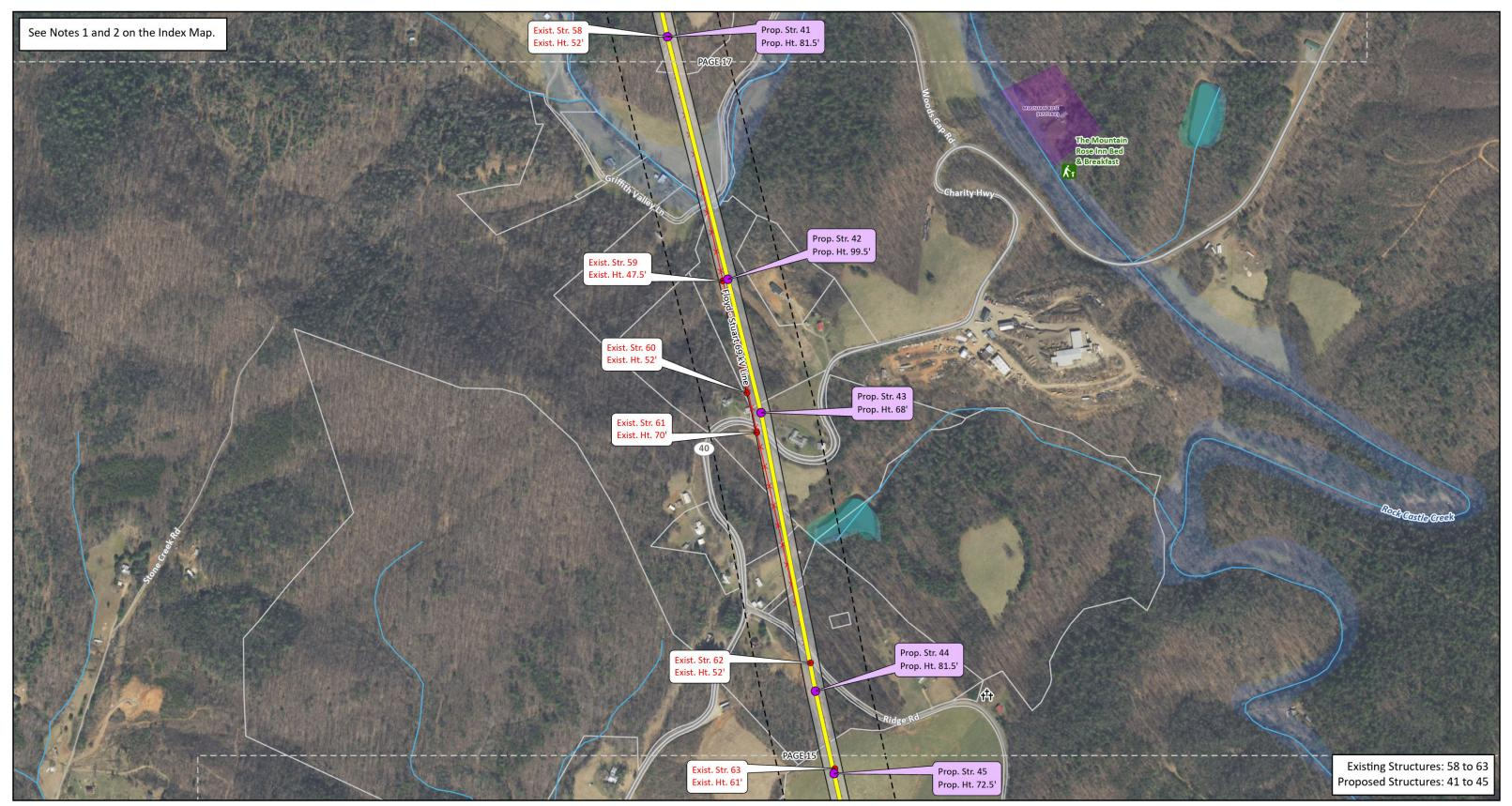
Date: 5/4/2023; Author: elundy; Project: 158529

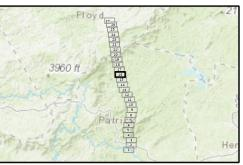
1,000

Map 15 of 27

Exhibit 8: Component 2 GIS Constraints Map








- Proposed Structure 0 Existing APCo Structure to be t[†]t Cemetery Removed Ŕτ Component 2 Proposed Route —— Highway (Single Circuit) ----- Road Existing Transmission Line to be
 - Retired
 - Proposed Right-of-Way (100')
- Filing Corridor (See Note 1)
- Birding and Wildlife Trail Sites
- —— Stream (NHD)

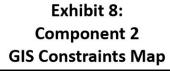
- Waterbody (NHD) Wetland (NWI) Floodplain Architectural Resource (VDHR) Map Tile
- Parcel Boundary (See Note 2)



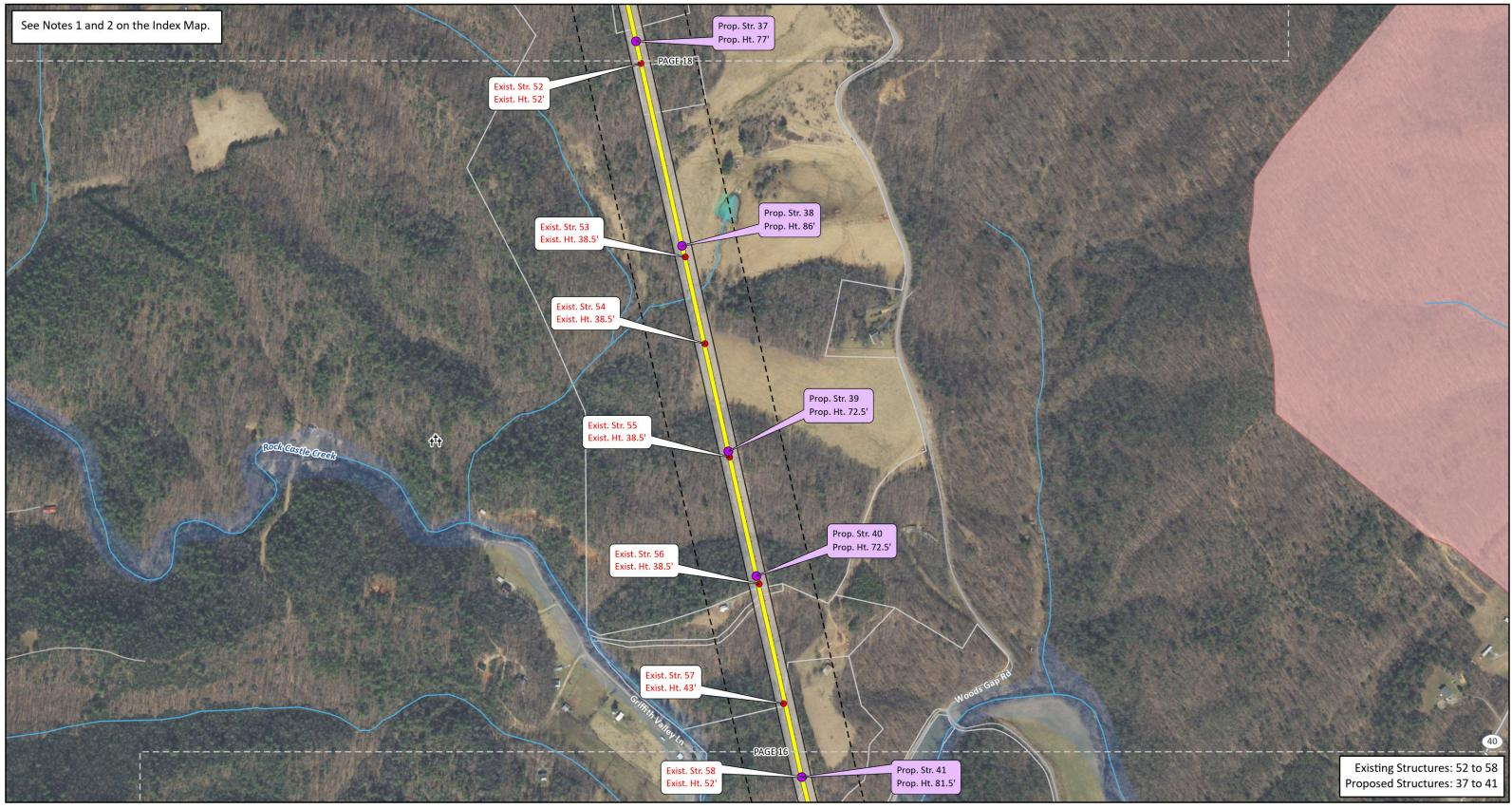
Date: 5/4/2023; Author: elundy; Project: 158529

1,000

Map 16 of 27



APPALACHIAN POWER An AEP Company



| Ploy d | • | Proposed Structure | Proposed Right-of-Way (100') | Waterbody (NHD) | | $\mathbf{\wedge}$ | Patrick & F |
|----------------------------------|----|--|---------------------------------|------------------------------|-----|-------------------|----------------------|
| 24 23 22 22 23 20 | | Existing APCo Structure to be | [] Filing Corridor (See Note 1) | Wetland (NWI) | - 8 | | Vi |
| | | Removed | † [†] † Cemetery | Floodplain | | V | Date: 5/4/2023; Auth |
| 111 | | Component 2 Proposed Route (Single Circuit) | ——— Highway | Local Conservation Land | | | |
| Patri | | Existing Transmission Line to be | Road | Map Tile | | 0 | 500 |
| | ×× | Retired | ——— Stream (NHD) | Parcel Boundary (See Note 2) | | | Feet |
| Her Her | | | | | 11 | | |

3960

Floyd Counties, Virginia

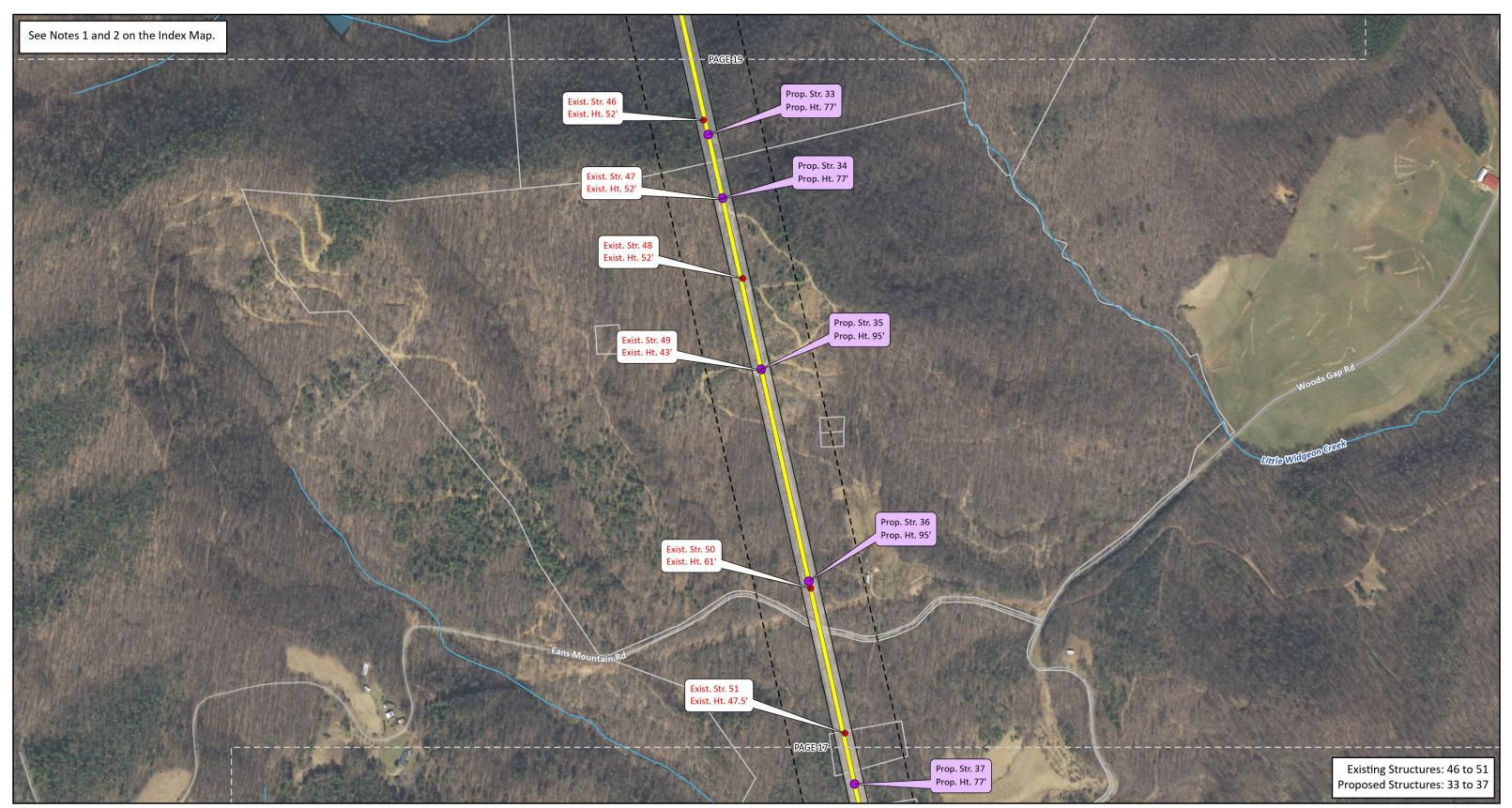
Author: elundy; Project: 158529

1,000

Map 17 of 27










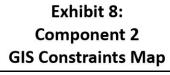




Date: 5/4/2023; Author: elundy; Project: 158529

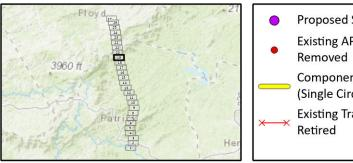
1,000

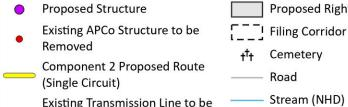
Map 18 of 27



APPALACHIAN POWER An AEP Company








- Existing Transmission Line to be
- Proposed Right-of-Way (100') Filing Corridor (See Note 1)

Waterbody (NHD)

- Wetland (NWI)
- Architectural Resource (VDHR)
- Map Tile
- Parcel Boundary (See Note 2)



Patrick & Floyd Counties, Virginia

Date: 5/4/2023; Author: elundy; Project: 158529

1,000

Map 19 of 27

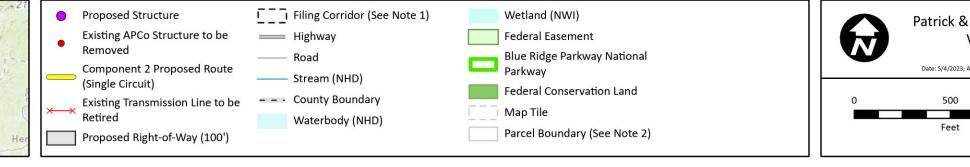


Exhibit 8:

Component 2







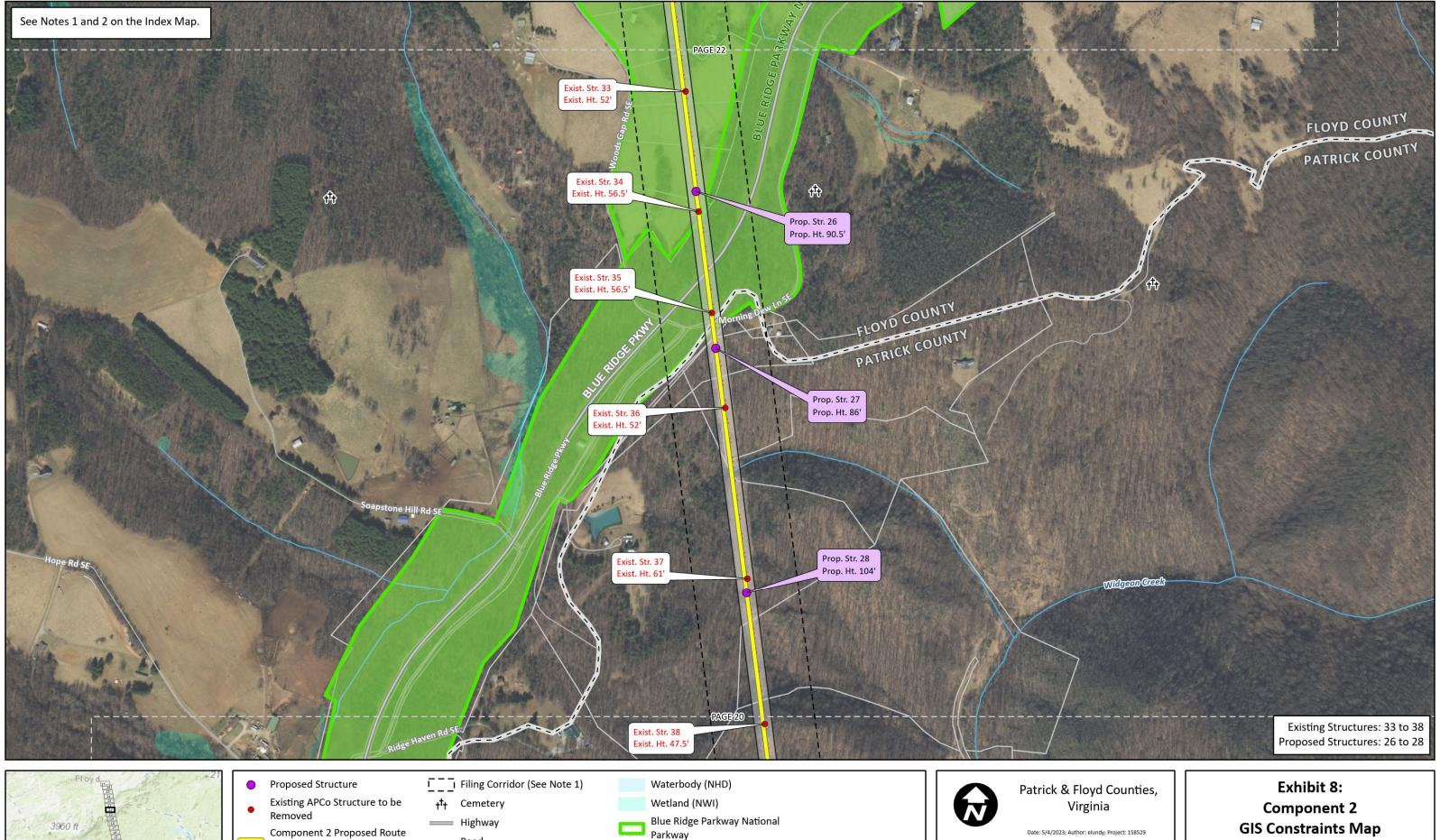
Date: 5/4/2023; Author: elundy; Project: 158529

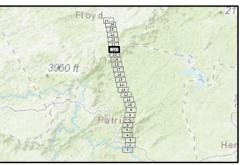
1,000

Map 20 of 27

Exhibit 8: Component 2 GIS Constraints Map








| 0 | Proposed Structure | | | |
|---|--------------------|--|--|--|
| | | | | |


- Component 2 Proposed Route (Single Circuit)
- Existing Transmission Line to be Retired
- Proposed Right-of-Way (100')

- Road
- Stream (NHD)
 - - · County Boundary





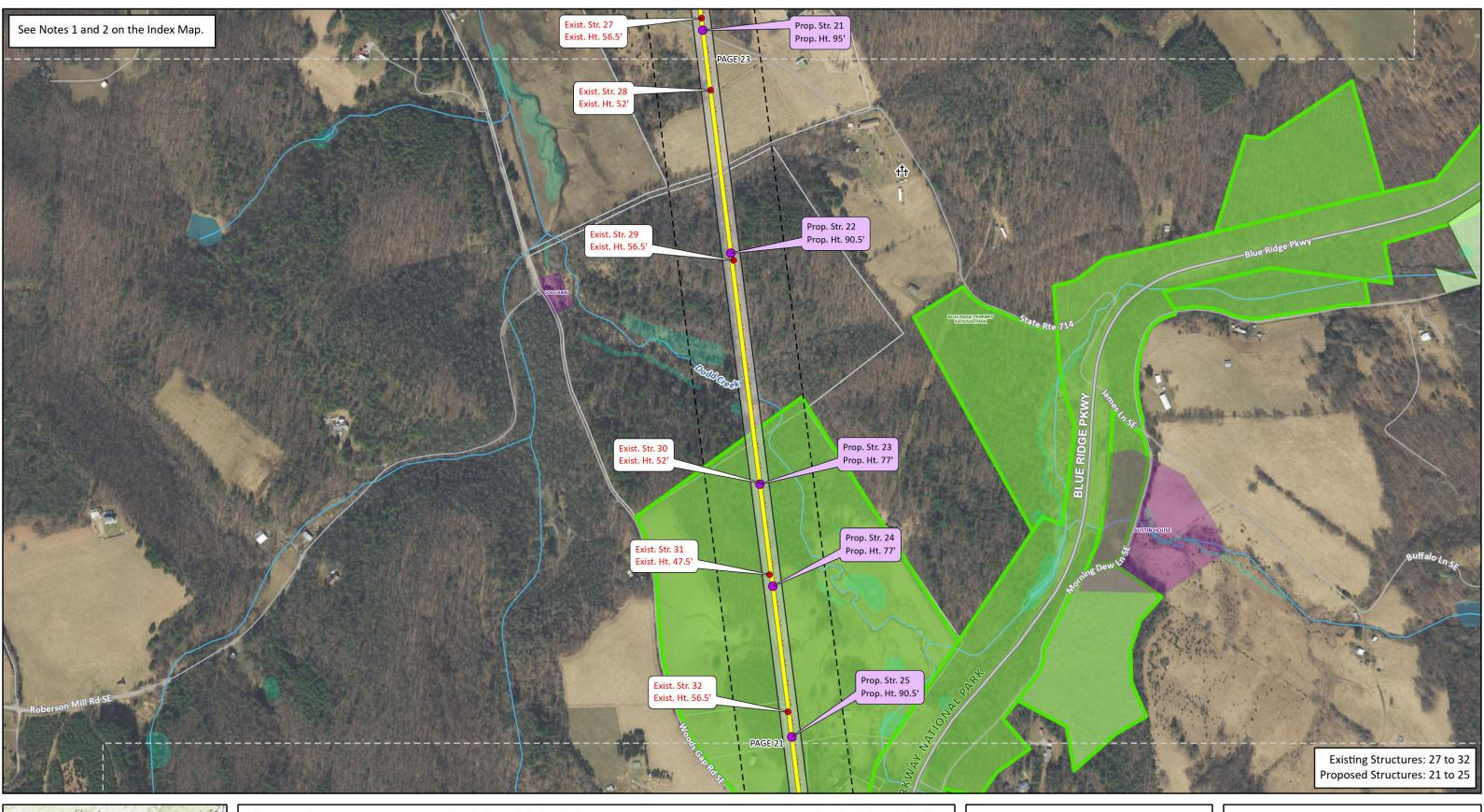






1,000

Map 21 of 27








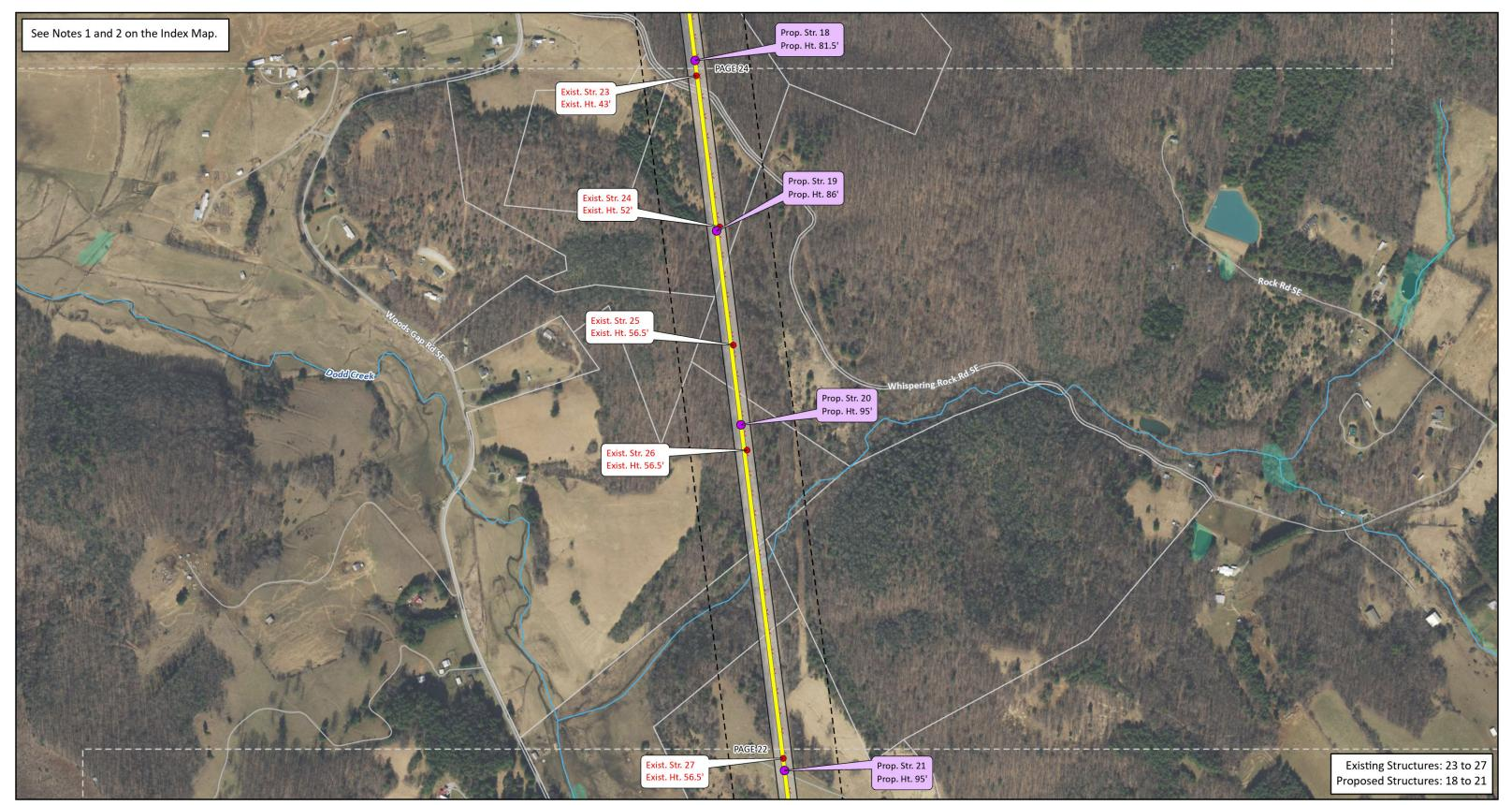
Date: 5/4/2023; Author: elundy; Project: 158529

1,000

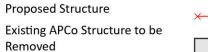
Map 22 of 27



APPALACHIAN POWER An AEP Company







Component 2 Proposed Route

(Single Circuit)

 \bigcirc

.

be Existing Transmission Line to be Retired

Proposed Right-of-Way (100')


—— Road

- Stream (NHD)
- Waterbody (NHD)

Wetland (NWI)

Map Tile

Parcel Boundary (See Note 2)



Patrick & Floyd Counties, Virginia

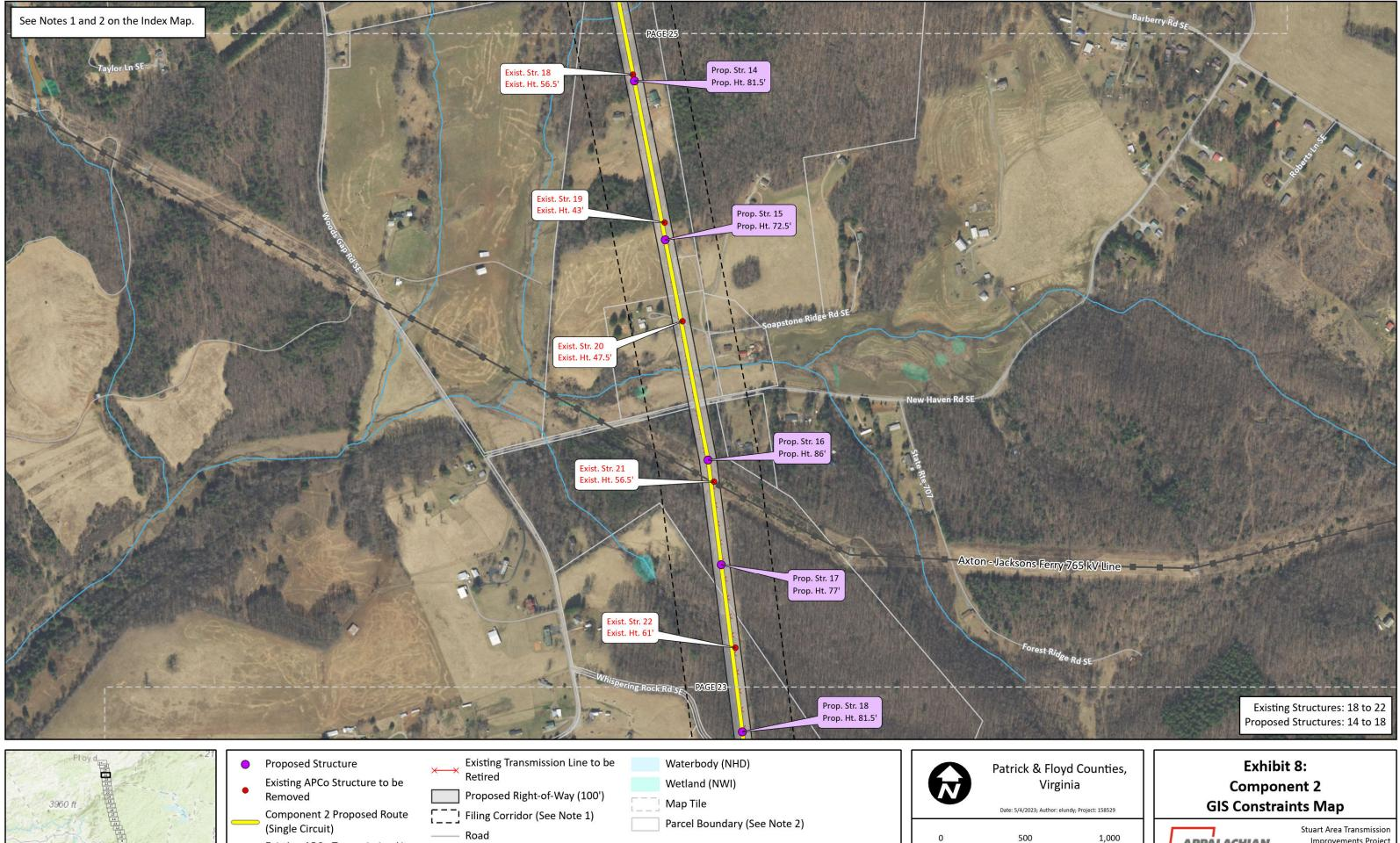
Date: 5/4/2023; Author: elundy; Project: 158529

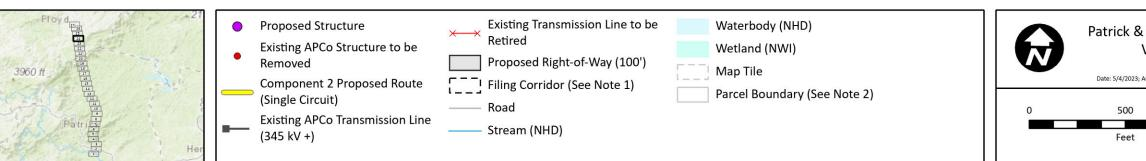
1,000

Map 23 of 27



APPALACHIAN POWER An ALP Company

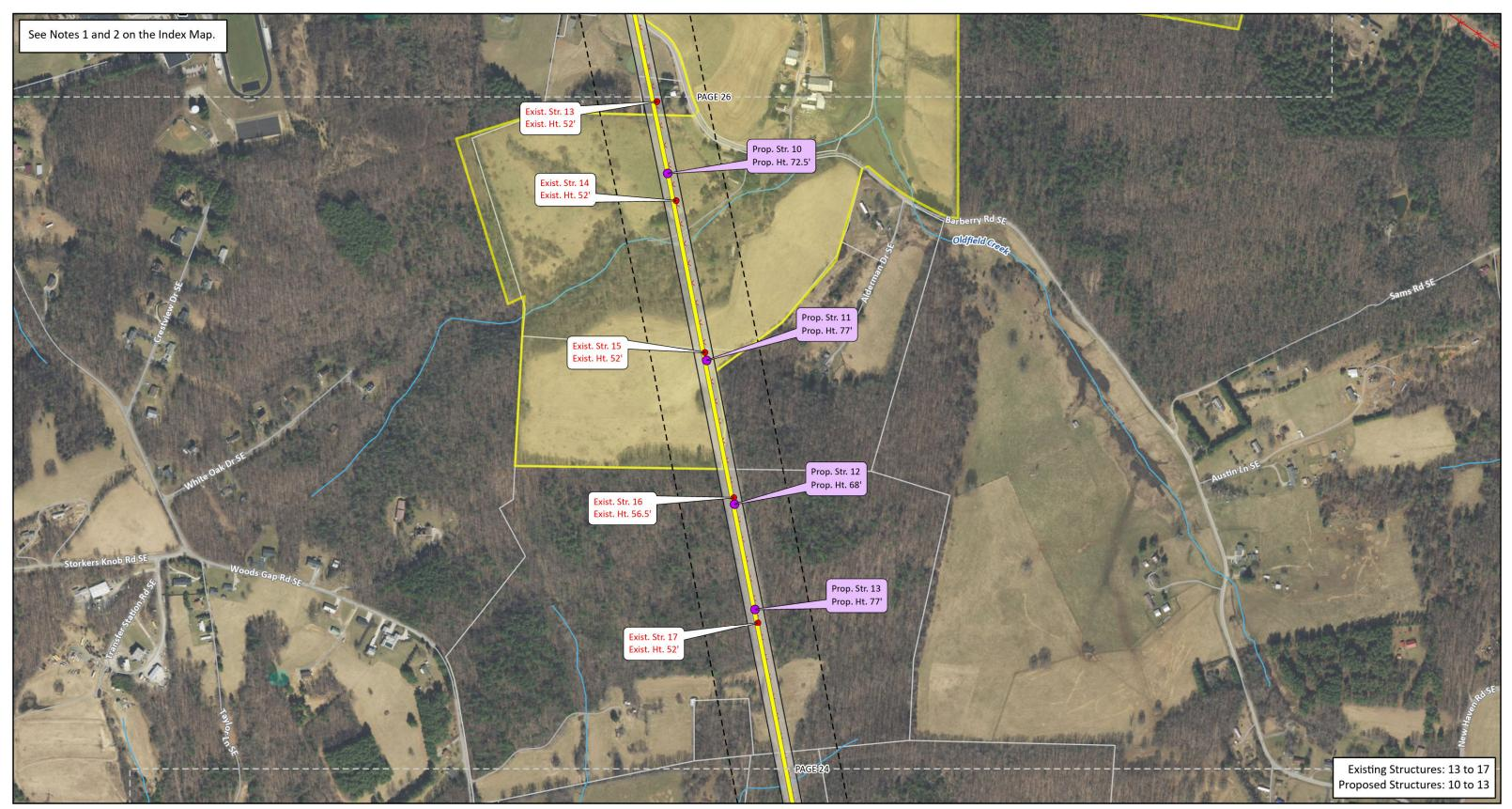




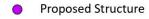
APPALACHIAN POWER An AEP Company

Map 24 of 27

Improvements Project Component 2: Mayo River (Stuart) to Floyd Transmission Improvements







.

- Existing APCo Structure to be Removed
- Component 2 Proposed Route (Single Circuit)
- Existing Transmission Line to be Retired
- Proposed Right-of-Way (100') Filing Corridor (See Note 1)

School

Road


Stream (NHD)

1

- - **VOF** Easement

Wetland (NWI)

- Map Tile
- Parcel Boundary (See Note 2)

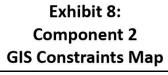


Patrick & Floyd Counties, Virginia

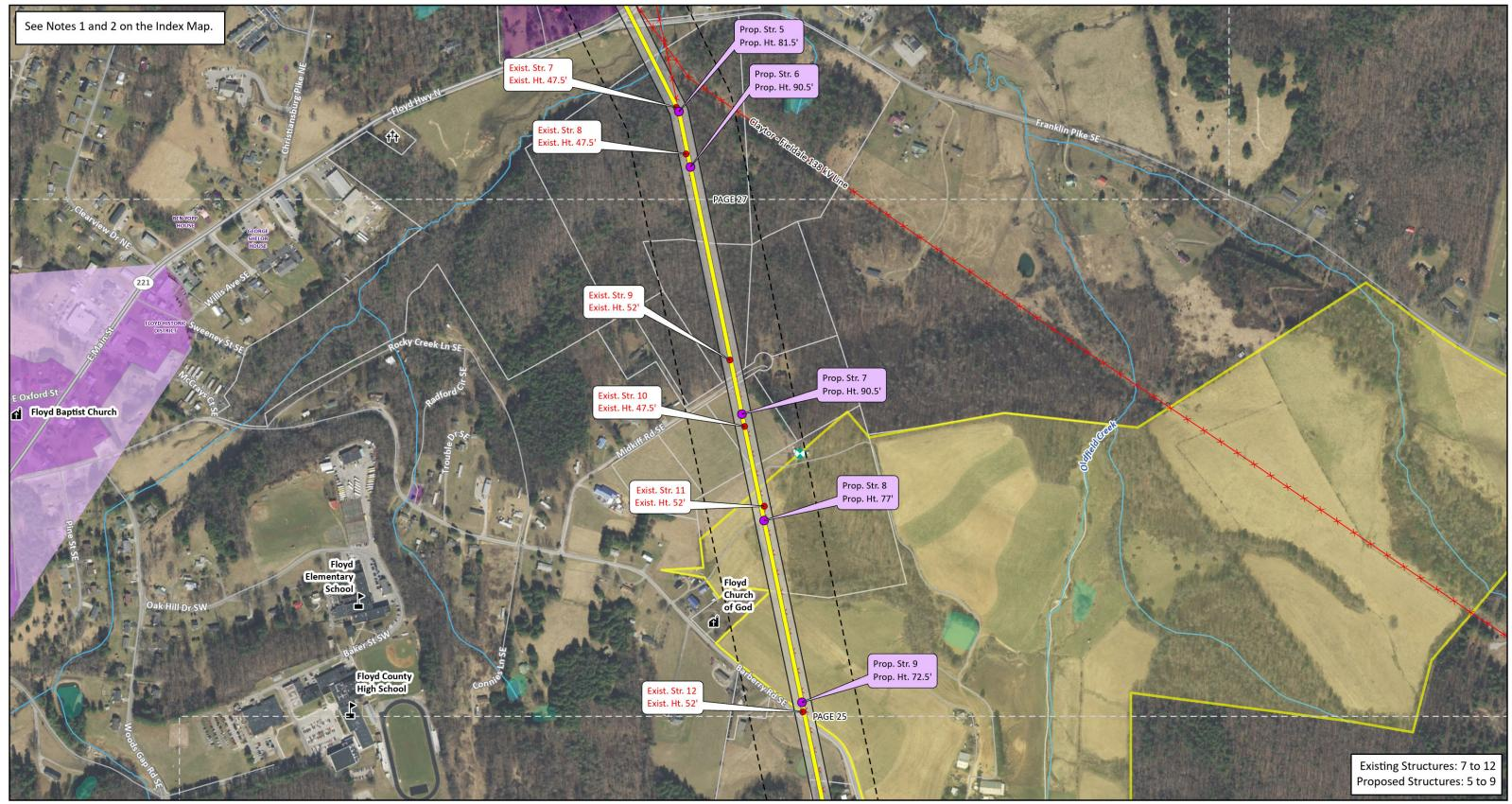
Date: 5/4/2023; Author: elundy; Project: 158529

1,000

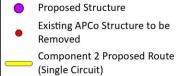
Map 25 of 27



APPALACHIAN POWER An AEP Company







Existing Transmission Line to be Retired

Proposed Right-of-Way (100') Filing Corridor (See Note 1)

fÎ Place of Worship


1 School

††† Cemetery

Cell Tower (FCC) =____ Highway

- Road - Stream (NHD) Waterbody (NHD)

Wetland (NWI)





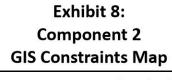


Patrick & Floyd Counties, Virginia

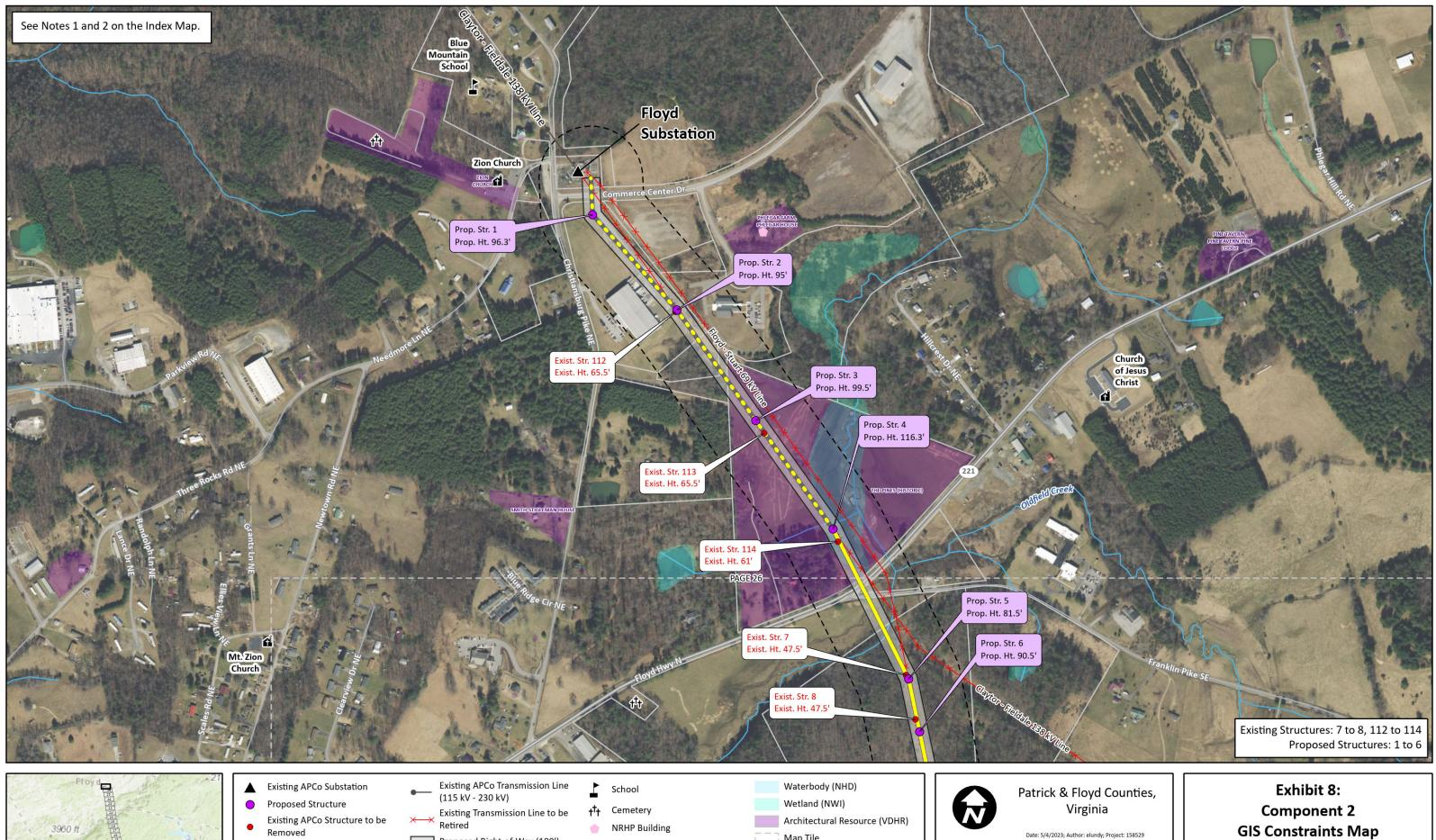
Date: 5/4/2023; Author: elundy; Project: 158529

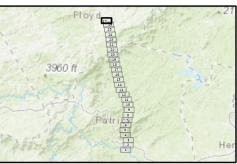
1,000

Map 26 of 27



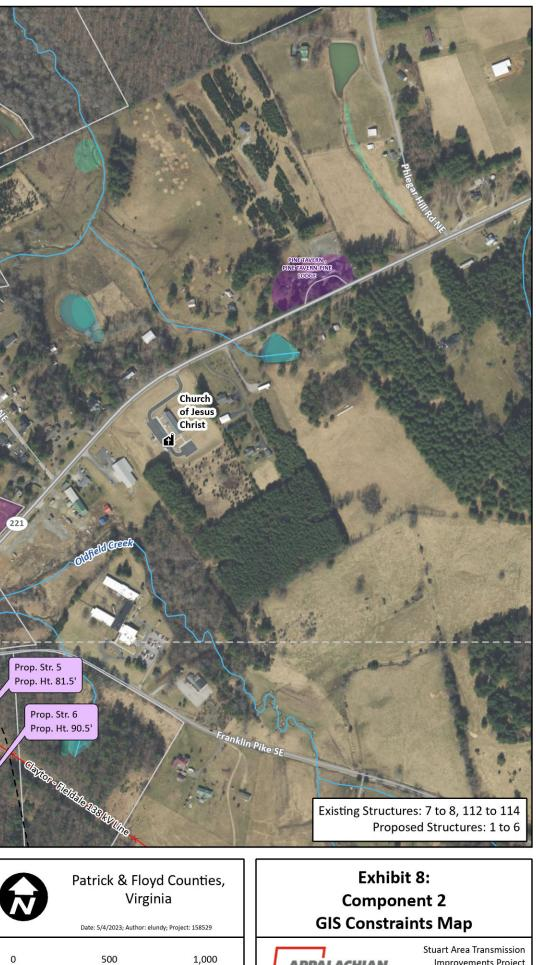






| Existing APCo Substati |
|------------------------|
| Proposed Structure |

- Component 2 Proposed Route
- (Single Circuit) Component 2 Proposed Route (Double Circuit)
- Proposed Right-of-Way (100') Filing Corridor (See Note 1) A Place of Worship
- =____ Highway ----- Road —— Stream (NHD)
- Map Tile Parcel Boundary (See Note 2)







Map 27 of 27

Improvements Project Component 2: Mayo River (Stuart) to Floyd Transmission Improvements